

Maritime Territorial and Exclusive Economic Zone (EEZ) Disputes Involving China: Issues for Congress

Ronald O'RourkeSpecialist in Naval Affairs

August 9, 2013

Congressional Research Service

7-5700 www.crs.gov R42784

Summary

This report presents policy and oversight issues for Congress arising from (1) maritime territorial disputes involving China in the South China Sea (SCS) and East China Sea (ECS) and (2) an additional dispute over whether China has a right under international law to regulate U.S. and other foreign military activities in its 200-nautical-mile maritime Exclusive Economic Zone (EEZ).

China is a party to multiple maritime territorial disputes in the SCS and ECS, including, in particular, disputes over the Paracel Islands, Spratly Islands, and Scarborough Shoal in the SCS, and the Senkaku Islands in the ECS. Maritime territorial disputes involving China in the SCS and ECS date back many years, and have periodically led to incidents and periods of increased tension. The disputes have again intensified in the past few years, leading to numerous confrontations and incidents, and heightened tensions between China and other countries in the region, particularly Japan, the Philippines, and Vietnam.

In addition to maritime territorial disputes in the SCS and ECS, China is involved in a dispute, particularly with the United States, over whether China has a right under international law to regulate the activities of foreign military forces operating within China's EEZ. The dispute appears to be at the heart of multiple incidents between Chinese and U.S. ships and aircraft in international waters and airspace in 2001, 2002, and 2009.

The issue of whether China has a right under the United Nations Convention on the Law of the Sea (UNCLOS) to regulate foreign military activities in its EEZ is related to, but ultimately separate from, the issue of maritime territorial disputes in the SCS and ECS. The two issues are related because China can claim EEZs from inhabitable islands over which it has sovereignty, so accepting China's claims to islands in the SCS or ECS could permit China to expand the EEZ zone within which China claims a right to regulate foreign military activities.

The EEZ issue is ultimately separate from the territorial disputes issue because even if all the territorial disputes in the SCS and ECS were resolved, and none of China's claims in the SCS and ECS were accepted, China could continue to apply its concept of its EEZ rights to the EEZ that it unequivocally derives from its mainland coast—and it is in this unequivocal Chinese EEZ that most of the past U.S.-Chinese incidents at sea have occurred.

China depicts its maritime territorial claims in the SCS using the so-called map of the nine-dash line that appears to enclose an area covering roughly 80% of the SCS. China prefers to discuss maritime territorial disputes with other parties to the disputes on a bilateral rather than multilateral basis, and has resisted U.S. involvement in the disputes. Some observers believe China is pursuing a policy of putting off a negotiated resolution of maritime territorial disputes so as to give itself time to implement a strategy of taking incremental unilateral actions that gradually enhance China's position in the disputes and consolidate China's de facto control of disputed areas. China's maritime territorial claims in the SCS and ECS appear to be motivated by a mix of factors, including potentially large undersea oil and gas reserves, fishing rights, nationalism, and security concerns.

The United States does not take a position (i.e., is neutral) regarding competing territorial claims over land features in the SCS and ECS. The U.S. position is that territorial disputes should be resolved peacefully—without coercion, intimidation, threats, or the use of force—and that claims

of territorial waters and EEZs should be consistent with customary international law of the sea, as reflected in UNCLOS. U.S. officials have stated that the United States has a national interest in the preservation of freedom of navigation as recognized in customary international law of the sea and reflected in UNCLOS. The United States, like most other countries, believes that coastal states under UNCLOS do not have the right to regulate foreign military activities in their EEZs. If China's position on the issue—that coastal states do have a right under UNCLOS to regulate the activities of foreign military forces in their EEZs—were to gain greater international acceptance under international law, it could substantially affect U.S. naval operations not only in the SCS and ECS, but around the world.

Maritime territorial and EEZ disputes involving China in the SCS and ECS raise a number of policy and oversight issues for Congress, including the following:

- the risk that the United States might be drawn into a crisis or conflict over a territorial dispute involving China, particularly since the United States has bilateral defense treaties with Japan and the Philippines;
- the risk of future incidents between U.S. and Chinese ships and aircraft arising from U.S. military survey and surveillance activities in China's EEZ;
- the impact of maritime territorial and EEZ disputes involving China on the overall debate on whether the United States should become a party to UNCLOS;
- implications for U.S. arms sales and transfers to other countries in the region, particularly the Philippines, which currently has limited ability to monitor maritime activity in the SCS on a real-time basis, and relatively few modern ships larger than patrol craft in its navy or coast guard;
- implications for the stationing and operations of U.S. military forces in the region, and for U.S. military procurement programs;
- implications for interpreting the significance of China's rise as an economic and military power, particularly in terms of China's willingness to accept international norms and operate within an international rules-based order;
- the impact on overall U.S. relations with China and other countries in the region; and
- the effect on U.S. economic interests, including oil and gas exploration in the SCS and ECS by U.S. firms, and on international shipping through the SCS and ECS, which represents a large fraction of the world's seaborne trade.

Decisions that Congress makes on these issues could substantially affect U.S. political and economic interests in the Asia-Pacific region and U.S. military operations in both the Asia-Pacific region and elsewhere.

Legislation in the 113th Congress concerning maritime territorial and EEZ disputes involving China in the SCS and ECS includes Section 1257 of H.R. 1960 (the FY2014 National Defense Authorization Act), H.R. 772, and S.Res. 167.

Contents

ntroduction	1
Background	1
Overview of Disputes	1
Maritime Territorial Disputes	
Dispute Regarding China's Rights Within Its EEZ	
Relationship of Maritime Territorial Disputes to EEZ Dispute	
Negotiations Between China and ASEAN on SCS Code of Conduct	
China's Approach to Territorial Disputes	
Some Key Elements	9
Map of the Nine-Dash Line	10
Motivations for Claims	
Strategy of Incremental Actions	16
Use of Law Enforcement Agency Ships and Fishing Vessels	20
Reported "Cabbage Strategy"	27
Possible Accelerated Pace of Actions.	28
U.S. Position on These Issues	30
Some Key Elements	30
Position Regarding Territorial Disputes in SCS	
Position Regarding Coastal State's Rights in Its EEZ	
Broader Regional Context	39
ssues for Congress	40
Risk of United States Being Drawn Into a Crisis or Conflict	40
U.SJapan Treaty on Mutual Cooperation and Security	
U.SPhilippines Mutual Defense Treaty	
Potential Oversight Questions for Congress	
Risk of U.SChina Incidents in China's EEZ	
Option of Reducing U.S. Survey and Surveillance Activities in China's EEZ	49
Option of Entering Into a U.SChina Incidents-at-Sea (INCSEA) Agreement	
Potential Oversight Questions for Congress	53
Whether United States Should Ratify United Nations Convention on the Law of the	
Sea (UNCLOS)	55
U.S. Arms Sales and Transfers to Philippines or Other Countries	
U.S. Military Forces	
Stationing and Operations of U.S. Forces in the Region	61
U.S. Weapon Acquisition Programs	63
Potential Oversight Questions for Congress	64
Interpreting China's Rise	64
U.S. Relations with Countries in the Region	
Economic Interests	69
Oil and Gas Exploration	
Commercial Shipping.	
Potential Oversight Questions for Congress	
egislative Activity in 113 th Congress	72
S.Res. 167 (Agreed to by the Senate)	
H.R. 1960 (FY2014 National Defense Authorization Act)	
H.R. 772	

Figures

Figure 1. Maritime Territorial Disputes Involving China	2
Figure 2. Locations of U.SChinese Incidents at Sea and In Air	
Figure 3. Map of the Nine-Dash Line	
Figure 4. EEZs Overlapping Zone Enclosed by Map of Nine-Dash Line	
Figure 5. EEZs in South China Sea and East China Sea	34
Figure 6. Claimable World EEZs	35
Appendixes	
Appendix A. Legislative Activity in 112 th Congress	80
Appendix B. 2002 Declaration on Conduct of Parties in South China Sea	83
Appendix C. Whether China Considers Its SCS Territorial Claims to Be a "Core Interest"	85
Appendix D. Excerpts from 2012 Hearings on UNCLOS	90
Contacts	
Author Contact Information.	101

Introduction

This report presents policy and oversight issues for Congress arising from (1) maritime territorial disputes involving China in the South China Sea (SCS) and East China Sea (ECS) and (2) an additional dispute over whether China has a right under international law to regulate U.S. and other foreign military activities in its maritime Exclusive Economic Zone (EEZ). Some of these disputes have intensified in recent years, increasing their prominence as a factor in U.S. relations with China and other countries in the region, and prompting heightened attention from U.S. policymakers. Decisions that Congress makes on issues arising from these disputes could substantially affect U.S. political and economic interests in the Asia-Pacific region and U.S. military operations in both the Asia-Pacific region and elsewhere.

As a basis for discussing the policy and oversight issues for Congress, this report first provides an overview of the maritime territorial and EEZ disputes involving China. China's maritime territorial disputes with other countries are discussed in greater detail in other CRS reports.² Additional CRS reports cover other aspects of U.S. relations with China and other countries in the region.

Background

Overview of Disputes

Maritime Territorial Disputes

China is a party to multiple maritime territorial disputes in the SCS and ECS, including in particular the following (see **Figure 1** for locations of the island groups listed below):

- a dispute over the **Paracel Islands** in the SCS, which are claimed by China and Vietnam, and occupied by China;
- a dispute over the **Spratly Islands** in the SCS, which are claimed entirely by China, Taiwan, and Vietnam, and in part by the Philippines, Malaysia, and Brunei, and which are occupied in part by all these countries except Brunei;
- a dispute over **Scarborough Shoal** in the SCS, which is claimed by China, Taiwan, and the Philippines; and
- a dispute over the **Senkaku Islands** in the ECS, which are claimed by China, Taiwan, and Japan, and administered by Japan.

¹ A country's EEZ includes waters extending up to 200 nautical miles from its land territory. Coastal states have the right under the United Nations Convention on the Law of the Sea (UNCLOS) to regulate foreign economic activities in their own EEZs. EEZs were established as a feature of international law by UNCLOS.

² See CRS Report R42930, *Maritime Territorial Disputes in East Asia: Issues for Congress*, by Ben Dolven, Shirley A. Kan, and Mark E. Manyin; CRS Report R42761, *Senkaku (Diaoyu/Diaoyutai) Islands Dispute: U.S. Treaty Obligations*, by Mark E. Manyin; CRS Report RL33436, *Japan-U.S. Relations: Issues for Congress*, coordinated by Emma Chanlett-Avery; and CRS Report RL33233, *The Republic of the Philippines and U.S. Interests*, by Thomas Lum.

JAPAN East China Sea CHINA Senkaku Islands Okinawa (Japan) BURMA LAOS Paracel Islands PHILIPPINES THAILAND South China CAMBODIA Sea Sprathy Islands MA LAYSTA BRUNEL 100 200 Miles **MALAYSIA** SINGAPORE INDONESIA

Figure I. Maritime Territorial Disputes Involving China

Island groups involved in principal disputes

Source: Map prepared by CRS using base maps provided by Esri.

Notes: Disputed islands have been enlarged to make them more visible.

The island names used above are the ones commonly used in the United States; in other countries, these islands are known by various other names. China, for example, refers to the Paracel Islands as the Xisha islands, to the Spratly Islands as the Nansha islands, to Scarborough Shoal as Huangyan island, and to the Senkaku Islands as the Diaoyu islands.

These island groups are not the only land features in the SCS and ECS—the two seas feature other islands, rocks, shoals, and reefs, as well as some near-surface submerged features. The territorial status of some of these other features is also in dispute. For example, the **Reed Bank**, a submerged atoll northeast of the Spratly Islands, is the subject of a dispute between China and the Philippines, and the **Macclesfield Bank**, a group of submerged shoals and reefs between the Paracel Islands and Scarborough Shoal, is claimed by China, Taiwan, and the Philippines. China refers to the Macclesfield Bank as the Zhongsha islands, even though they are submerged features rather than islands.

It should also be noted that there are additional maritime territorial disputes in the Western Pacific that do not involve China.³

Maritime territorial disputes in the SCS and ECS date back many years, and have periodically led to incidents and periods of increased tension. The disputes have again intensified in the past few years, leading to numerous confrontations and incidents involving fishing vessels, oil exploration vessels, paramilitary maritime law enforcement vessels, naval ships, and military aircraft. The intensification of the disputes is due in part to an increase in assertiveness by China in stating and defending its maritime territorial claims, and to increasingly assertive reactions by other countries, particularly Japan, the Philippines, and Vietnam. Energy exploration, fishing rights, nationalism, and security concerns appear to be four underlying factors.

Incidents over territorial disputes in the SCS and ECS have included standoffs between opposing vessels, ship collisions, the arrest and temporary detention of fishing vessel crew members, the roping off of waters between islands to prevent other ships from entering, the cutting of underwater cables, the firing of shots (including some with rubber bullets) from ships, the use of water cannons (high-pressure sprays) from ship to ship, the alleged use of targeting radars on military ships against opposing military ships, and the scrambling of military aircraft in response to the approach of other military aircraft. Officials and private citizens have traveled to some of the disputed land features to plant flags or otherwise assert claims of sovereignty, and governments have disagreed over offshore oil and gas leasing rights.

The recent intensification of the disputes has substantially heightened tensions between China and other countries in the region, particularly Japan, the Philippines, and Vietnam. Heightened tensions have been reflected in strongly worded government statements, the cancellation of official meetings and exchanges, impassioned street protests that in some cases have included acts such as the burning of other countries' flags, boycotts of Japanese products in China, and some attacks against Japanese citizens and businesses in China.

_

³ North Korea and South Korea, for example, have not reached final agreement on their exact maritime border; South Korea and Japan are involved in a dispute over the Liancourt Rocks—a group of islets in the Sea of Japan that Japan refers to as the Takeshima islands and South Korea as the Dokdo islands; and Japan and Russia are involved in a dispute over islands dividing the Sea of Okhotsk from the Pacific Ocean that Japan refers to as the Northern Territories and Russia refers to as the South Kuril Islands.

⁴ One observer states that "notable incidents over sovereignty include the Chinese attack on the forces of the Republic of Vietnam [South Vietnam] in the Paracel Islands in 1974, China's attack on Vietnamese forces near Fiery Cross Reef [in the Spratly Islands] in 1988, and China's military ouster of Philippines forces from Mischief Reef [also in the Spratly Islands] in 1995." Peter Dutton, "Three Dispute and Three Objectives," *Naval War College Review*, Autumn 2011: 43. A similar recounting can be found in Department of Defense, *Annual Report to Congress, Military and Security Developments Involving the People's Republic of China*, 2011, p. 15.

Dispute Regarding China's Rights Within Its EEZ

In addition to maritime territorial disputes in the SCS and ECS, China is involved in a dispute, particularly with the United States, over whether China has a right under international law to regulate the activities of foreign military forces operating within China's EEZ. The position of the United States and most countries is that while the United Nations Convention on the Law of the Sea (UNCLOS), which established EEZs as a feature of international law, gives coastal states the right to regulate economic activities (such as fishing and oil exploration) within their EEZs, it does not give coastal states the right to regulate foreign military activities in the parts of their EEZs beyond their 12-nautical-mile territorial waters. The position of China and 26 other countries (i.e., a minority group among the world's nations) is that UNCLOS gives coastal states the right to regulate not only economic activities, but also foreign military activities, in their EEZs. In response to a request from CRS to identify the countries taking this latter position, the U.S. Navy states that

countries with restrictions inconsistent with the Law of the Sea Convention [i.e., UNCLOS] that would limit the exercise of high seas freedoms by foreign navies beyond 12 nautical miles from the coast are [the following 27]:

Bangladesh, Brazil, Burma, Cambodia, Cape Verde, China, Egypt, Haiti, India, Iran, Kenya, Malaysia, Maldives, Mauritius, North Korea, Pakistan, Portugal, Saudi Arabia, Somalia, Sri Lanka, Sudan, Syria, Thailand, United Arab Emirates, Uruguay, Venezuela, and Vietnam.⁶

Other observers provide different counts of the number of countries that take the position that UNCLOS gives coastal states the right to regulate not only economic activities but also foreign military activities in their EEZs. For example, one set of observers, in an August 2013 briefing, stated that 18 countries seek to regulate foreign military activities in their EEZs, and that three of these countries—China, North Korea, and Peru—have directly interfered with foreign military activities in their EEZs.

The dispute over whether China has a right under UNCLOS to regulate the activities of foreign military forces operating within its EEZ appears to be at the heart of multiple incidents between Chinese and U.S. ships and aircraft in international waters and airspace, including incidents in March 2001, September 2002, March 2009, and May 2009 in which Chinese ships and aircraft confronted and harassed the U.S. naval ships *Bowditch*, *Impeccable*, and *Victorious* as they were conducting survey and ocean surveillance operations in China's EEZ, and an incident on April 1, 2001, in which a Chinese fighter collided with a U.S. Navy EP-3 electronic surveillance aircraft flying in international airspace about 65 miles southeast of China's Hainan Island in the South

-

⁵ The legal term under UNCLOS for territorial waters is territorial seas. This report uses the more colloquial term territorial waters to avoid confusion with terms like South China Sea and East China Sea.

⁶ Source: Navy Office of Legislative Affairs e-mail to CRS, June 15, 2012. The e-mail notes that two additional countries—Ecuador and Peru—also have restrictions inconsistent with UNCLOS that would limit the exercise of high seas freedoms by foreign navies beyond 12 nautical miles from the coast, but do so solely because they claim an extension of their territorial sea beyond 12 nautical miles.

⁷ Source: Joe Baggett and Pete Pedrozo, briefing for Center for Naval Analysis Excessive Chinese Maritime Claims Workshop, August 7, 2013, slide entitled "What are other nations' views?" (slide 30 of 47). The slide also notes that there have been "isolated diplomatic protests from Pakistan, India, and Brazil over military surveys" conducted in their EEZs.

China Sea, forcing the EP-3 to make an emergency landing on Hainan Island. Figure 2 shows the locations of these incidents.



Figure 2. Locations of U.S.-Chinese Incidents at Sea and In Air

Source: Mark E. Redden and Phillip C. Saunders, *Managing Sino-U.S. Air and Naval Interactions: Cold War Lessons and New Avenues of Approach*, Washington, Center for the Study of Chinese Military Affairs, Institute for National Strategic Studies, National Defense University, September 2012. Detail of map shown on page 6.

⁸ For discussions of some of these incidents and their connection to the issue of military operating rights in EEZs, see

Number 7, December 2010, 124 pp. See also CRS Report RL30946, *China-U.S. Aircraft Collision Incident of April* 2001: Assessments and Policy Implications, by Shirley A. Kan et al.

Raul Pedrozo, "Close Encounters at Sea, The USNS Impeccable Incident," *Naval War College Review*, Summer 2009: 101-111; Jonathan G. Odom, "The True 'Lies' of the *Impeccable* Incident: What Really Happened, Who Disregarded International Law, and Why Every Nation (Outside of China) Should Be Concerned," *Michigan State Journal of International Law*, vol. 18, no. 3, 2010: 16-22, accessed online September 25, 2012, at http://papers.ssrn.com/sol3/papers.cfm?abstract_id=1622943; Oriana Skylar Mastro, "Signaling and Military Provocation in Chinese National Security Strategy: A Closer Look at the Impeccable Incident," *Journal of Strategic Studies*, April 2011: 219-244; and Peter Dutton, ed., *Military Activities in the EEZ, A U.S.-China Dialogue on Security and International Law in the Maritime Commons*, Newport (RI), Naval War College, China Maritime Studies Institute, China Maritime Study

The incidents shown in **Figure 2** are the ones most commonly cited, but some observers list additional incidents as well. For example, one set of observers, in an August 2013 briefing, provided the following list of incidents in which China has challenged or interfered with operations by U.S. ships and aircraft and ships from India's navy:

- USNS Bowditch (March 2001)
- EP-3 Incident (April 2001)
- USNS Impeccable (March 2009)
- USNS Victorious (May 2009)
- USS George Washington (July-November 2010)
- U-2 Intercept (June 2011)
- INS [Indian Naval Ship] Airavat (July 2011)
- INS [Indian Naval Ship] Shivalik (June 2012)
- USNS Impeccable (July 2013)⁹

Regarding the last of the incidents listed above, these observers state that on July 3, 2013, a "CMS [China Maritime Surveillance] patrol vessel [i.e., a Chinese maritime law enforcement ship] challenged USNS Impeccable while she was conducting a military survey 100 nm off the coast of China in the East China Sea." Regarding an event reported to have taken place in June rather than July, a July 25, 2013, press report, stated:

In June, the U.S. surveillance ship Impeccable was challenged by a Chinese maritime ship in what a video of the encounter describes as the East China Sea.

The Impeccable was radioed by Chinese officials and told that it shouldn't be operating "without the permission of the Chinese government."

The U.S. Navy 7th Fleet issued a statement Wednesday [July 24] saying: "The two ships were operating in international waters beyond the territorial seas of any nation. The navigation and maneuvers of the two ships were conducted in a safe and professional manner in accordance with international norms, standards, rules and laws."

At a July 11, 2013, press briefing at the Pentagon with Adm. Samuel J. Locklear III, Commander, U.S. Pacific Command, the following exchange occurred:

Q: Jim Miklaszewski with NBC. Just to follow up on that, you know it wasn't too long ago that—that the Chinese military, especially at sea, was provocative, if not confrontational. How would you describe the mil-to-mil relationship between the U.S. military and the Chinese today?

_

⁹ Source: Joe Baggett and Pete Pedrozo, briefing for Center for Naval Analysis Excessive Chinese Maritime Claims Workshop, August 7, 2013, slide entitled "Notable EEZ Incidents with China," (slide 37 of 47).

¹⁰ Source: Joe Baggett and Pete Pedrozo, briefing for Center for Naval Analysis Excessive Chinese Maritime Claims Workshop, August 7, 2013, slide entitled "Current Trends?" (slide 46 of 47).

¹¹ William Cole, "Chinese Help Plan For Huge War Game Near Isles," *Honolulu Star-Advertiser*, July 25, 2013: 1. See also Bill Gertz, "Inside the Ring: New Naval Harassment in Asia," July 17, 2013.

ADM. LOCKLEAR: Well, Jim, I would say it's not provocative certainly. I'd say it's—that we have, particularly in the—in the Asia-Pacific, in the areas that are closer to—to the Chinese homeland, that we have been able to conduct operations around each other in a very professional and increasingly professional manner.

Some of this had to do with the lessons that were learned a number of years ago by some of the unfortunate encounters.

Now, it doesn't mean that—that we won't have in the future, you know, the potential for miscalculation, particularly as it relates to, you know, young commanders or young COs of ships and airplanes that—that could be—find—find themselves in difficult positions.

But we are having a—an ongoing dialogue with the Chinese military about, you know, what are the, kind of the rules of the road of how we manage our relationship as the Chinese navy inevitably gets larger and inevitably will come out further from their territorial seas. The U.S. presence in the Asia-Pacific's not going anywhere. So we have to manage our ability to operate around each other. And I think that's—it's a doable thing. 12

Relationship of Maritime Territorial Disputes to EEZ Dispute

The issue of whether China has the right under UNCLOS to regulate foreign military activities in its EEZ is related to, but ultimately separate from, the issue of maritime territorial disputes in the SCS and ECS. The two issues are related because China can claim EEZs from inhabitable islands over which it has sovereignty, so accepting China's claims to islands in the SCS or ECS could permit China to expand the EEZ zone within which China claims a right to regulate foreign military activities.

The EEZ issue is ultimately separate from the territorial disputes issue because even if all the territorial disputes in the SCS and ECS were resolved, and none of China's claims in the SCS and ECS were accepted, China could continue to apply its concept of its EEZ rights to the EEZ that it unequivocally derives from its mainland coast—and it is in this unequivocal Chinese EEZ that most of the past U.S.-Chinese incidents at sea have occurred.

Press reports of maritime disputes in the SCS and ECS often focus on territorial disputes while devoting little or no attention to the related but ultimately separate EEZ dispute. From the U.S. perspective, however, the EEZ dispute is arguably as significant as the maritime territorial disputes because of its potential for leading to a U.S-Chinese incident at sea and because of its potential for affecting U.S. military operations not only in the SCS and ECS, but around the world (see "Position Regarding Coastal State's Rights in Its EEZ" below).

Negotiations Between China and ASEAN on SCS Code of Conduct

In 2002, China and the 10 member states of the Association of Southeast Asian Nations (ASEAN)¹³ signed a non-binding Declaration on the Conduct (DOC) of Parties in the South China Sea in which the parties, among other things,

_

¹² Department of Defense Press Briefing by Adm. Locklear in the Pentagon Briefing Room, July 11, 2013, accessed August 9, 2013, at http://www.defense.gov/transcripts/transcript.aspx?transcriptid=5270.

¹³ The member states of ASEAN are Brunei, Cambodia, Indonesia, Laos, Malaysia, Myanmar, the Philippines, Singapore, Thailand, and Vietnam.

... reaffirm their respect for and commitment to the freedom of navigation in and overflight above the South China Sea as provided for by the universally recognized principles of international law, including the 1982 UN Convention on the Law of the Sea....

... undertake to resolve their territorial and jurisdictional disputes by peaceful means, without resorting to the threat or use of force, through friendly consultations and negotiations by sovereign states directly concerned, in accordance with universally recognized principles of international law, including the 1982 UN Convention on the Law of the Sea....

... undertake to exercise self-restraint in the conduct of activities that would complicate or escalate disputes and affect peace and stability including, among others, refraining from action of inhabiting on the presently uninhabited islands, reefs, shoals, cays, and other features and to handle their differences in a constructive manner....

...reaffirm that the adoption of a [follow-on] code of conduct in the South China Sea would further promote peace and stability in the region and agree to work, on the basis of consensus, towards the eventual attainment of this objective....¹⁴

U.S. officials since 2010 have encouraged ASEAN and China to develop the follow-on binding code of conduct mentioned in the final paragraph above. ¹⁵ In July 2011, China and ASEAN adopted a preliminary set of principles for implementing the DOC. China and ASEAN have conducted negotiations on the follow-on code of conduct, but China has not yet agreed with the ASEAN member states on a final text. ¹⁶ An August 5, 2013, press report states that "China is in

We support ASEAN and China's efforts to develop an effective Code of Conduct, as called for in the 2002 ASEAN-China Declaration. History has shown that a region united by rules and norms enjoys greater peace and stability, and a Code of Conduct can be an important element of the emerging rules-based order in the region. While it is up to the parties to agree to the terms of a Code of Conduct, we believe that it should be based on the widely accepted and universal principles of the UN Charter, the international law of the sea, as reflected in the Law of the Sea Convention, the Treaty of Amity and Cooperation, and the 2002 Declaration on Conduct. An effective Code of Conduct would also create a rules-based framework for managing and regulating the conduct of parties in the South China Sea, including preventing and managing disputes.

(Testimony [prepared statement] of Kurt Campbell, Assistant Secretary of State Bureau of East Asian and Pacific Affairs, U.S. Department of State, Before the Senate Foreign Relations Committee, Subcommittee on East Asian and Pacific Affairs, September 20, 2012, [on] Maritime Territorial Disputes and Sovereignty Issues in Asia, p. 5.)

China, with its ally Cambodia, on Monday once again stalled plans by Southeast Asian nations to develop a system for resolving disputes in the South China Sea, the strategic and energy-rich waterway where China is at odds with various countries regarding competing territorial claims....

It was the second time in four months that China appears to have influenced Cambodia, a beneficiary of Chinese development and military aid, to put forward its case. In July, the association failed to issue a communiqué at the end of its conference of foreign ministers after Cambodia refused to allow any mention of the South China Sea....

At the heart of the diplomatic tangle between China and its neighbors is a decade-long effort, supported by the United States, to develop a code of conduct aimed at minimizing the risk of conflict in the waterway.

China's position is that it will deal with a code of conduct "when the time is right," and only on the basis of bilateral negotiations rather than multilateral talks. China has consistently said it does not believe that the Southeast Asian group is a proper forum for dealing with the issue.

(continued...)

1

¹⁴ For the full text of the declaration, see **Appendix B**.

¹⁵ For example, Kurt Campbell, the Assistant Secretary of State for East Asian Pacific Affairs, testified to the East Asian and Pacific Affairs subcommittee of the Senate Foreign Relations Committee on September 20, 2012, that

¹⁶ A November 20, 2012, press report states:

no rush to sign a proposed agreement on maritime rules with Southeast Asia governing behavior in the disputed South China Sea, and countries should not have unrealistic expectations, the Chinese foreign minister said on Monday [August 5]."¹⁷

China's Approach to Territorial Disputes

Some Key Elements

China's approach toward maritime territorial disputes in the SCS and ECS includes the following elements, among others:¹⁸

- China depicts its maritime territorial claims in the SCS using the so-called map of the nine-dash line (see "Map of the Nine-Dash Line" below).
- China argues that its maritime territorial claims in the SCS and ECS have historical routes going back hundreds of years.
- China often characterizes its maritime territorial claims in the SCS and ECS as "indisputable," although they are disputed by other parties.
- China states that it wants to resolve its maritime territorial disputes peacefully. At the same time, while it periodically has been cooperative in managing its disputes, it has indicated no readiness to back down or compromise on its claims.
- China prefers to discuss maritime territorial disputes with other parties to the disputes on a bilateral rather than multilateral basis. Some observers believe China prefers bilateral talks because China is much larger than any other country in the region, giving China a potential upper hand in any bilateral meeting.
- China generally has resisted multilateral approaches to resolving maritime territorial disputes, stating that such approaches would internationalize the disputes, although the disputes are by definition international even when addressed on a bilateral basis. (China's participation with the ASEAN states in the 2002 DOC and in negotiations with the ASEAN states on the follow-on binding code of conduct represents a departure from this general preference.)
 Some observers believe China generally resists multilateral approaches because

(...continued)

(Jane Perlez, "China Stalls Move To Quell Asia Disputes Over Territory," New York Times, November 20, 2012. See also Ian Storey, "Slipping Away? A South China Sea Code of Conduct Eludes Diplomatic Efforts, Center for a New American Security, March 20, 2013, East and South China Seas Bulletin #11, accessed March 25, 2013, at http://www.cnas.org/files/documents/publications/CNAS_Bulletin_Storey_Slipping_Away.pdf.)

¹⁷ Ben Blanchard, "China Says In No Hurry to Sign South China Sea Accord," *Reuters.com*, August 5, 2013.

¹⁸ In addition to the elements listed here, Chinese officials in early 2010, according to some press reports, began describing their territorial claims in the South China Sea as a "core interest"—a phrase that was interpreted as meaning that, for the Chinese, the issue is comparable in importance to China's interest in Taiwan and Tibet. Whether these press reports were accurate—that is, whether Chinese officials in 2010 actually described China's territorial claims in the SCS as a core interest—is a matter of some dispute. Accurate or not, accounts of the reported "core interest" formulation prompted concern among observers. Later in 2010, it was reported that China appeared to have backed away from the idea of describing its claims in the SCS as a core interest. For additional information on China's reported position on this issue during 2010, see **Appendix C**.

they could give smaller countries in the region (principally the ASEAN member states) an opportunity to present a united front to China, which could reduce advantages China might gain from being larger than any other individual country in the region.

- China has resisted U.S. involvement in the disputes. 19
- Some observers believe China is pursuing a policy of putting off a negotiated resolution of maritime territorial disputes so as to give itself time to implement a strategy of taking incremental unilateral actions, none of them individually significant enough to provoke an open conflict, that over time wear down the resistance of other parties, gradually enhance China's position in the disputes, and consolidate China's *de facto* control of disputed areas. (See "Strategy of Incremental Actions" below.)
- China increasingly is using ships from its paramilitary maritime law enforcement agencies, rather than ships from its regular Navy, to assert and defend its maritime territorial claims. Some observers believe China also uses civilian fishing ships to assert and defend its maritime territorial claims. (See "Use of Law Enforcement Agency Ships and Fishing Vessels" below.)

Elements like those above are not unique to China: other countries in the region, for example, argue that their own maritime territorial claims have historical roots or are indisputable, or have indicated little or no readiness to back down or compromise on their claims.²⁰

Map of the Nine-Dash Line

China often presents its territorial claims in the SCS using the so-called map of the nine-dash line—a Chinese map of the SCS showing nine line segments that, if connected, would enclose an area covering roughly 80% of the SCS (**Figure 3**).

Since 2010, when Hillary Clinton re-affirmed that freedom of navigation in the South China Sea was a U.S. national interest, a key aim of China's policy in the South China Sea has been to discourage U.S. involvement and the internationalisation of the disputes. From Beijing's perspective, ASEAN countries have been using the U.S. as a hedge to counter-balance its growing power, and Washington has been using them to expand its regional presence. Beijing also fears that U.S. involvement will internationalise the territorial disputes in the South China Sea, isolating China and further hindering its efforts to achieve its desired outcome.

(International Crisis Group, *Stirring Up the South China Sea ([Part] I)*, Asia Report Number 223, April 23, 2012, p. 7.)

¹⁹ One set of observers states:

²⁰ See, for example, Matthew Pennington, "Japan PM: No Compromise With China On Island Claim," *Yahoo.com* (*Associated Press*), September 26, 2012.

CHINA CAMDODIA SOUTH CHINA SEA INDONESIA

Figure 3. Map of the Nine-Dash Line

Example submitted by China to the United Nations in 2009

Source: Communication from China to the United Nations dated May 7, 2009, English version, accessed online on August 30, 2012, at http://www.un.org/Depts/los/clcs_new/submissions_files/submission_vnm_37_2009.htm.

The area inside the nine line segments far exceeds what is claimable as territorial waters under customary international law of the sea as reflected in UNCLOS, and, as shown in **Figure 4**, includes waters that are within the claimable EEZs (and in some places are quite near the coasts) of the Philippines, Malaysia, Brunei, and Vietnam.

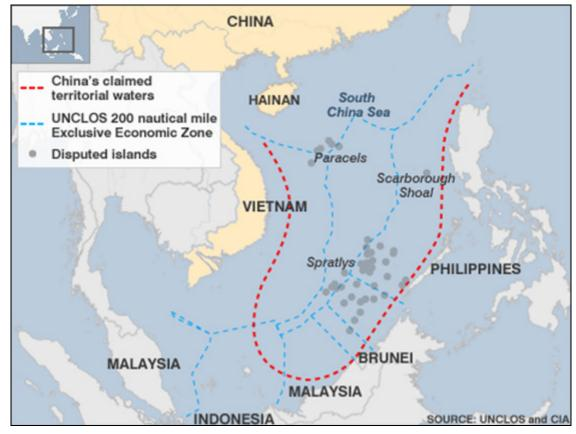


Figure 4. EEZs Overlapping Zone Enclosed by Map of Nine-Dash Line

Source: Source: Eurasia Review, September 10, 2012.

Notes: (1) The red line shows the area that would be enclosed by connecting the line segments in the map of the nine-dash line. Although the label on this map states that the waters inside the red line are "China's claimed territorial waters," China has maintained ambiguity over whether it is claiming full sovereignty over the entire area enclosed by the nine line segments. (2) The EEZs shown on the map do not represent the totality of maritime territorial claims by countries in the region. Vietnam, to cite one example, claims all of the Spratly Islands, even though most or all of the islands are outside the EEZ that Vietnam derives from its mainland coast.

The map of the nine-dash line, also called the U-shaped line or the cow tongue,²¹ predates the establishment of the People's Republic of China (PRC) in 1949. The map has been maintained by the PRC government, and maps published in Taiwan also show the nine line segments.²² In a

Beginning in the 1930s and 1940s, the Republic of China began publishing regional maps with a dashed line around the perimeter of South China Sea. After taking power in 1949, the CCP [Chinese Communist Party] maintained this claim. Both the PRC and Taiwan continue to base their South China Sea claims on that broad delineation....

(continued...)

²¹ The map is also sometimes called the map of the nine dashed lines (as opposed to nine-dash line), perhaps because some maps (such as **Figure 3**) show each line segment as being dashed.

²² DOD states that

document submitted to the United Nations on May 7, 2009, that included the map as an attachment, China stated:

China has indisputable sovereignty over the islands in the South China Sea and the adjacent waters, and enjoys sovereign rights and jurisdiction over the relevant waters as well as the seabed and subsoil thereof (see attached map [of the nine-dash line]). The above position is consistently held by the Chinese Government, and is widely known by the international community.²³

China has maintained some ambiguity over whether it is using the map of the nine-dash line to claim full sovereignty over the entire sea area enclosed by the nine-dash line, or something less than that.²⁴ It does appear clear, however, that China at a minimum claims sovereignty over the

(...continued)

Before the CCP took power in 1949, the Chinese government regarded the South China Sea as a region of geostrategic interest and a part of China's "historical waters." As early as the 1930's, the Republic of China was considering a broad line delineating the South China Sea as Chinese territory. The "U-shaped" dashed line that began appearing on Chinese maps in 1947 continues to define PRC claims to the South China Sea.

(Department of Defense, *Annual Report to Congress, Military and Security Developments Involving the People's Republic of China*, 2011, pp. 15 and 39. The government of the Republic of China moved to Taiwan in 1949.)

Another observer states:

China and Taiwan maintain overlapping, related claims to all the islands in the South China Sea. In 1947 the Nationalist government of the Republic of China began to publish maps with a U-shaped series of lines in the South China Sea delineating its maritime boundaries.... These maps were based on a 1935 internal government report prepared to define the limits of China, many parts of which were dominated by outside powers at the time. Though the exact nature of the claim was never specified by the Nationalist government, the cartographic feature persisted in maps published by the Communist Party after it came to power on the mainland in 1949, and today the U-shaped line's nine dashes in the South China Sea remain on maps published both in China and on Taiwan. (Peter Dutton, "Three Disputes and Three Objectives, China and the South China Sea," *Naval War College Review*, Autumn 2011: 44-45.)

Another observer states:

The prevailing basis for China's historic claims to the SCS (South China Sea) is the U-shaped line (also called nine-dotted line, or nine-dash line) officially drawn on the Chinese map in 1947 by the then—Chinese Nationalist Government, which was originally an "eleven-dotted-line". After the Communist Party of China took over mainland China and formed the People's Republic of China in 1949, the line was adopted and revised to nine as endorsed by Zhou Enlai.

(Hong Nong, "Interpreting the U-shape Line in the South China, Sea," accessed online on September 28, 2012, at http://chinausfocus.com/peace-security/interpreting-the-u-shape-line-in-the-south-china-sea/.)

The Chinese government appears to maintain a studied policy of ambiguity about the line's meaning. Among Chinese scholars and officials, however, there appear to be four dominant schools of thought....

Sovereign Waters. The first approach taken by some Chinese policy analysts is that the expanse enclosed by the U-shaped line should be considered fully sovereign Chinese waters, subject to the complete measure of the government's authority, presumably as either internal waters or territorial seas....

Historic Waters. Some Chinese have suggested that the concept of "historic waters" enables the government legitimately to claim broad control over the South China Sea. The concept, a variation (continued...)

Congressional Research Service

²³ Communication from China to the United Nations dated May 7, 2009, English version, accessed online on August 30, 2012, at http://www.un.org/Depts/los/clcs_new/submissions_files/submission_vnm_37_2009.htm.

²⁴ One observer states:

island groups inside the nine line segments—China's domestic Law on the Territorial Sea and Contiguous Zone, enacted in 1992, specifies that China claims sovereignty over all the island groups inside the nine line segments.²⁵

(...continued)

on China's claim of sovereignty in the South China Sea, reflects the view held by many Chinese academics and policy makers that the nine-dash line represents a claim to historic waters, historic "title," or at least some kind of exclusive rights to administer the waters and territory within the line's boundaries....

Island Claims. Some Chinese academics and policy makers view the U-shaped line as asserting a claim to sovereignty over all the islands, rocks, sandbars, coral heads, and other land features that pierce the waters of the South China Sea, as well as to whatever jurisdiction international law of the sea allows coastal states based on sovereignty over these small bits of land....

Security Interests. Finally, a fourth Chinese perspective is that the U-shaped line reflects China's long-standing maritime security interests in the South China Sea and that these security interests should have legal protection. The Chinese have long viewed the Bohai Gulf, the Yellow Sea, the East China Sea, and the South China Sea—the "near seas"—as regions of core geostrategic interest and as parts of a great defensive perimeter established on land and at sea to protect China's major population and economic centers along the coasts.

(Peter Dutton, "Three Disputes and Three Objectives, China and the South China Sea," Naval War College Review, Autumn 2011: 45-48.)

Another observer states:

There are four schools of thoughts among China's academies on the interpretation of this line. namely the line of boundary, the line of historic waters, the line of historic rights and the line of ownership of the features. [The] "Line of Boundary" theory simply indicates that the U-shape line defines the limit or extent of China's territory. The basis of this theory is comparatively weak in international law, and has been criticized even by some Chinese scholars....

We have to realize that the formulation of the concept of historic waters requires an adjustment of the generally accepted law of the sea regimes...

There also exists the separable term of 'historic rights'—normally in high seas areas, but without any connotations as to sovereignty in the locale, such as historic fishing rights. The 2006 Barbados/Trinidad and Tobago Arbitration case entails the argument of historic rights of fishing. The term 'historic rights' is broader than that of 'historic waters'. In its widest sense, it implies that a State claiming to exercise certain jurisdictional rights in what usually basically satisfy the same, or at least similar, supposed requirements for establishing 'historic waters' claims per se, particularly those of continuous and long usage with the acquiescence of relevant other States....

Currently, the theory of "sovereignty + UNCLOS + historic rights" prevails among the Chinese scholars. According to this theory, China enjoys sovereignty over all the features within this line, and enjoys sovereign right and jurisdiction, defined by the UNCLOS, for instance, EEZ and continental shelf when the certain features fulfill the legal definition of Island Regime under Article 121 of UNCLOS. In addition to that, China enjoys certain historic rights within this line, such as fishing rights, navigation rights and priority rights of resource development.

(Hong Nong, "Interpreting the U-shape Line in the South China, Sea," accessed online September 28, 2012, at http://chinausfocus.com/peace-security/interpreting-the-u-shape-line-in-the-south-

²⁵ Peter Dutton, "Three Disputes and Three Objectives, China and the South China Sea," Naval War College Review, Autumn 2011: 45, which states: "In 1992, further clarifying its claims of sovereignty over all the islands in the South China Sea, the People's Republic of China enacted its Law on the Territorial Sea and Contiguous Zone, which specifies that China claims sovereignty over the features of all of the island groups that fall within the U-shaped line in the South China Sea: the Pratas Islands (Dongsha), the Paracel Islands (Xisha), Macclesfield Bank (Zhongsha), and the Spratly Islands (Nansha)." See also International Crisis Group, Stirring Up the South China Sea ([Part] I), Asia Report Number 223, April 23, 2012, pp. 3-4.

Motivations for Claims

China's maritime territorial claims in the SCS and ECS appear to be motivated by several factors, including the following:

- Oil and gas reserves and mineral deposits. The SCS and ECS are believed to
 include potentially large undersea oil and gas reserves as well as seabed mineral
 deposits. China has growing energy needs, and technological improvements in
 recent years have made oil and gas development in certain offshore locations
 more feasible. Sovereignty over inhabitable islands in the SCS and ECS would
 permit China to claim EEZs around those islands, bringing some of these
 resources under China's control.
- **Fishing rights.** The waters of the SCS and ECS include multiple fishing areas. Growing demand for protein-rich foods and the depletion of certain near-shore fishing areas are encouraging regional fishing fleets to shift to waters further from shore. Sovereignty over inhabitable islands in the SCS and ECS would permit China to claim EEZs around those islands, bringing some of those fishing areas under China's control.
- **Nationalism.** China's view that its maritime territorial claims in the SCS and ECS have deep historical roots and are indisputable has helped make the claims a matter of national pride. Defending China's position in disputes over the islands has become a focus of nationalistic zeal in China.²⁶
- Shipping lanes. A large fraction of the world's seaborne trade, including a significant percentage of oil shipped from the Persian Gulf to China, Japan, and other countries in the region, passes through the SCS.²⁷ Sovereignty over islands in the SCS and ECS would permit China to use them as locations for monitoring that shipping and, in time of crisis or conflict, potentially protecting or interdicting it.
- Security buffer zones. Sovereignty over islands in the SCS and ECS would permit China to declare territorial waters around them to a distance of 12 nautical miles, and to use them as locations for monitoring and responding to operations by foreign naval forces in surrounding waters. This could enhance China's ability to use the SCS and ECS as security buffer zones for protecting the Chinese mainland from foreign naval forces, including, for example, U.S. naval forces responding to a crisis or conflict involving Taiwan. Sovereignty over islands in the SCS and ECS would also permit China to declare EEZs around the inhabitable islands out to a distance of 200 nautical miles. Since China believes it

²⁶ One set of observers states that

Beijing has deliberately imbued the South China Sea disputes with nationalist sentiment by perpetually highlighting China's historical claims. This policy has led to a growing domestic demand for assertive action. While Beijing has been able to rein in nationalist sentiment over the South China Sea when it adopts a specific policy, this heated environment still limits its policy options and its ability to manage the issue.

⁽International Crisis Group, *Stirring Up the South China Sea ([Part] I)*, Asia Report Number 223, April 23, 2012, executive summary. See also pp. 26-28.)

²⁷ See, for example, "The South China Sea Is An Important World Energy Trade Route," U.S. Energy Information Administration, April 4, 2013, accessed April 9, 2013, at http://www.eia.gov/todayinenergy/detail.cfm?id=10671.

has a right under international law to regulate the activities of foreign military forces in its EEZ, declaring such EEZs could, in China's view, further enhance China's ability to use the SCS and ECS as security buffer zones.

• **Ballistic missile submarine bastion.** China has built a submarine base at Hainan island in the SCS. ²⁸ Some observers believe that China in coming years will operate ballistic missile submarines from that base as part of China's strategic nuclear deterrent force. Increasing control of the SCS could help China use the SCS as a secure operating bastion for those submarines. ²⁹

Motives like those above are not unique to China; the maritime territorial claims of other countries in the region appear to be motivated by similar factors, particularly those relating to oil and gas reserves, fishing rights, nationalism, and security concerns.³⁰

Strategy of Incremental Actions

Regarding the strategy of incremental actions that some observers believe China is pursuing, which some observers refer to as a "salami-slicing" strategy, one observer states:

[W]hat about an adversary that uses "salami-slicing," the slow accumulation of small actions, none of which is a casus belli, but which add up over time to a major strategic change? U.S. policymakers and military planners should consider the possibility that China is pursuing a salami-slicing strategy in the South China Sea, something that could confound Washington's military plans....

The goal of Beijing's salami-slicing would be to gradually accumulate, through small but persistent acts, evidence of China's enduring presence in its claimed territory, with the intention of having that claim smudge out the economic rights granted by UNCLOS and perhaps even the right of ships and aircraft to transit what are now considered to be global commons. With new "facts on the ground" slowly but cumulatively established, China would hope to establish de facto and de jure settlements of its claims....

... the Pentagon intends to send military reinforcements to the region and is establishing new tactical doctrines for their employment against China's growing military power. But policymakers in Washington will be caught in a bind attempting to apply this military power against an accomplished salami-slicer. If sliced thinly enough, no one action will be dramatic enough to justify starting a war. How will a policymaker in Washington justify drawing a red line in front of a CNOOC oil rig anchoring inside Vietnam's EEZ, or a Chinese frigate chasing off a Philippines survey ship over Reed Bank, or a Chinese infantry platoon appearing on a pile of rocks near the Spratly Islands? When contemplating a grievously costly war with a major power, such minor events will appear ridiculous as casus belli. Yet when accumulated over time and space, they could add up to a fundamental change in the region....

A salami-slicer puts the burden of disruptive action on his adversary. That adversary will be in the uncomfortable position of drawing seemingly unjustifiable red lines and engaging in

_

²⁸ Hainan island is shown in **Figure 3** and **Figure 4**. China's ownership of Hainan island is not in dispute.

²⁹ For an article discussing this motive, see Michael Richardson, "A Nuclear Dimension To China's Maritime Claims," *Singapore Straits Times*, September 3, 2012: 21.

³⁰ For a discussion of the nationalism factor, see Patrick M. Cronin, "Statesmen Need Patience to Calm Public Jingoism As Disputes Flare," *Global Times* (www.globaltimes.cn), September 12, 2012.

indefensible brinkmanship. For China, that would mean simply ignoring America's Pacific fleet and carrying on with its slicing, under the reasonable assumption that it will be unthinkable for the United States to threaten major-power war over a trivial incident in a distant sea.³¹

Another observer states that China's approach

constitutes a clear effort to create a new normal. By acting as though it exercises jurisdiction over the islands and adjacent waters, Beijing surrounds its maritime territorial claims with an air of normalcy. Making and enforcing law to control territory is the essence of sovereignty. Left unchallenged, new facts on the ground will harden into a new status quo.³²

A March 6, 2013, news report states:

China's naval and paramilitary ships are churning up the ocean around islands it disputes with Tokyo in what experts say is a strategy to overwhelm the numerically inferior Japanese forces that must sail out to detect and track the flotillas....

"The operational goal in the East China Sea is to wear out the Japanese Maritime Self Defence Force and the Japan Coast Guard," said James Holmes, a maritime strategy expert at the Newport, Rhode Island U.S. Naval War College....

"I believe China for the time being focuses resources on the South China Sea, which is a higher priority for them now," said Yoshihiko Yamada, a maritime policy expert and professor at Tokai University.

"But, if they shift more resources to the East China Sea, the coast guard alone would not be able to handle the situation."

There is evidence Japan's coast guard is feeling the pressure.

It plans to form a new, 600-member unit equipped with 12 patrol ships that will be deployed exclusively on missions around the disputed islands.

Sporadic acts of coercion and intimidation may not produce outcomes as visible or decisive as a battlefield victory. A series of showdowns may pass without an end in sight or any tangible gain for China. But, the cumulative effects of a continuing stalemate could induce strategic fatigue that in turn advances China's aims. Short of a shooting war, Chinese provocations are too slight for the United States to intervene militarily. Staying below the escalation threshold adds maneuver room to test U.S. steadfastness while solidifying its own claims.

As China pushes and probes, regional expectations that Washington should do something would inevitably mount even as weaker nations look for signs of wavering U.S. resolve. The prospects of recurring confrontations with little hope of direct U.S. intervention could weigh heavily on Southeast Asian capitals. Applied with patience and discipline, such a strategy of exhaustion could gradually erode regional confidence and undermine the political will to resist.

(Toshi Yoshihara, "War By Other Means: China's Political Uses of Seapower," *The Diplomat* (http://thediplomat.com), September 26, 2012.)

_

³¹ Robert Haddick, "Salami Slicing in the South China Sea," *SmallWarsJournal.com*, August 3, 2012. Another observer similarly states:

³² James R. Holmes, "Beijing's Goal: A New Normal," *The Diplomat* (http://thediplomat.com/the-naval-diplomat), December 4, 2012.

And, it is boosting its budget to buy ships and aircraft by 23 percent to 32.5 billion yen (\$348.15 million) for the year starting in April.

The coast guard also plans to add 119 personnel in the year starting next month. That would be the biggest staff increase in 32 years.³³

Another observer states:

As the National People's Congress opened in Beijing [in March 2013], Vice Minister of Foreign Affairs Fu Ying warned that the country had sent an "important signal" to the region that it would respond "decisively" to provocations on territorial disputes.

That means we can expect Beijing to continue with its "reactive assertiveness" foreign policy tactic. China has perfected this approach in its ongoing maritime disputes in the South and East China Seas.

The approach allows Beijing to use perceived provocations as a chance to change the status quo in its favor—all the while insisting the other party started the trouble....

That is not to say that Beijing is necessarily looking for external troubles, as it remains preoccupied with maintaining the momentum of economic development and preventing domestic problems from erupting into potentially destabilizing unrest.

But unfortunately, there is little appetite in Beijing for blunting the edge of China's "reactively assertive" foreign policy. If anything, opinions are going the other way. As Fu Ying, Vice Minister for Foreign Affairs, put it: When facing provocations, the Chinese public "hopes that China will be even more assertive." If there is any perceived slight, no matter how minor, expect China to pounce.³⁴

An April 22, 2013, press report states:

Reuters interviews with fishermen in two coastal Philippine towns—some of whom tried to fish the shoal as recently as this month—show how the Philippines has effectively ceded sovereignty of the reef about 124 nautical miles off its coast after a naval stand-off last year....

... the fishermen's accounts vividly show how China's expanding, assertive naval reach could be overtaking diplomatic efforts to ease a crisis whose stakes have risen with the U.S. military's "pivot" to refocus its forces on Asia.

In rare first-hand descriptions of the situation at the remote outcrop claimed by both China and the Philippines, the men described being chased off aggressively by large, fast-moving, white[-painted] Chinese [maritime law enforcement agency] ships armed with guns and rockets. In recent months, they said the Chinese vessels had laid down thick undersea ropes to keep fishing boats out.³⁵

-

³³ David Lague, "China Navy Seeks to 'Wear Out' Japanese Ships in Disputed Waters," *Reuters (www.reuters.com)*, March 6, 2013. See also Yuka Hayashi, "Island Spat Tests Japan's Coast Guard," *Wall Street Journal*, December 12, 2012.

³⁴ Stephanie Kleine-Ahlbrandt, "China: New Leaders, Same Assertive Foreign Policy," CNN, March 8, 2013, accessed March 22, 2013, at http://edition.cnn.com/2013/03/08/opinion/china-foreign-policy-kleine-ahlbrandt.

³⁵ Manuel Magato, "Insight: China Consolidates Sea Claims As Asian Diplomacy Struggles," *Reuters.com*, April 22, 2013. See also Rodel Rodis, "China's Salami-Slicing Cabbage Strategy to Seize PH Islands and Reefs," *Global Nation* (continued...)

Another observer states:

China's furtive, incremental encroachments into neighboring countries' borderlands have emerged as a key destabilizing element in Asia. While China's navy and a part of its air force focus on asserting revanchist territorial and maritime claims in the South China and East China seas, its army has been active in the mountainous borderlands with India, trying to alter the line of control bit by bit.

Beijing's favored frontier strategy is pivoted on "salami slicing." This involves a steady progression of small actions, none of which serves as a casus belli by itself, yet which over time lead cumulatively to a strategic transformation in China's favor.

By relying on stealth aggression, China's strategy aims to seriously limit the options of the targeted countries by confounding their deterrence plans and making it difficult for them to devise proportionate or effective counteractions....

To assert its claims in the South China and East China seas, the incremental tools China employs range from granting hydrocarbon-exploration leases to asserting expansive fishing rights—all designed to advance its territorial and maritime claims.

In the East China Sea, China has employed paramilitary agencies in a campaign of attrition against Japan over the Senkaku Islands—an offensive that has already succeeded in shaking the status quo by making the rest of the world recognize the existence of a dispute. Taking on Japan, its former occupier and historical rival, is part of China's larger search for new seabed resources and for strategic ascendancy in the western Pacific by breaking out of what it perceives to be the "first island chain"—a string that includes the Senkakus, Taiwan and some islands controlled by Vietnam and the Philippines.

China's aim in the South China Sea is to slowly but surely legitimize its presence in the 80 percent of the sea it now claims formally. Through repeated and growing acts, China is etching a lasting presence in these zones.

Among the ways Beijing has sought to establish new "facts" on the ground in the South China Sea is to lease hydrocarbon and fishing territories inside other disputant states' 200-nautical-mile exclusive economic zones, as defined by the United Nations Convention on the Law of the Sea. Such leases are designed to circumscribe the treaty-granted economic rights of other claimant states while expanding China's control of the region's oil and gas wealth.

China has even established "Sansha City" on Woody Island in the Paracels as its administrative base for the South China Sea, setting up a local civilian government and a military garrison there to oversee the entire region. In its latest effort to present a fait accompli over its occupation of the Paracels, it has started tourist cruises to those disputed islands.

To be sure, Beijing usually is careful to slice very thinly so as to avoid any dramatic action that could become a cause of war. Indeed, it has shown a knack of disaggregating any action into several parts and then pursuing each element separately in such a manner as to allow the different pieces to eventually fall in place.

(...continued)

Inquirer (http://globalnation.inquirer.net), June 3, 2013.

This shrewdness helps to keep its opponents off balance and in a bind on how to respond. In fact, as a skillful salami-slicer that camouflages offense as defense, China acts in ways not only to undercut its opponents' deterrence, but also to cast the burden of starting a war on them. Any targeted state is presented with a strategic Hobson's choice: either endure the loss or face a dangerous and costly war with an emerging great power.³⁶

An August 8, 2013, press report states:

China deployed ships to waters near islands disputed with Japan for a record 28 hours, drawing a formal protest as it repeated a strategy of pressing its territorial claims through bolder projections of maritime power.

Ships from China's newly formed coast guard remained in the Japanese-controlled waters for the longest time since Japan bought the islands last year, Cabinet Secretary Yoshihide Suga said at a briefing in Tokyo today. Japan's Foreign Ministry summoned a Chinese diplomat and "sternly protested," he said.

The Chinese deployment mirrors an approach it has taken to press its sovereignty claim in a dispute with the Philippines over the Scarborough Shoal in the South China Sea. The moves come as China expands its defense spending and President Xi Jinping seeks to make China a maritime power in the region.

"It's very similar," said Chiaki Akimoto, director of the Tokyo bureau of the Royal United Services Institute for Defense and Security Studies, referring to China's actions toward Japan and the Philippines. "The idea is to escalate little by little. At the same time, they want to see how Japan reacts." 37

Use of Law Enforcement Agency Ships and Fishing Vessels

Law Enforcement Agency Ships

China often uses paramilitary maritime law enforcement agency ships, rather than ships from China's navy—known formally as the People's Liberation Army (PLA) Navy, or PLAN—to assert and defend its claims in the SCS and ECS. DOD states that "China prefers to use its civilian maritime agencies in these disputes, and use the PLA Navy further ashore from disputed areas or as an escalatory measure." 38

China until recently had several paramilitary maritime law enforcement agencies, including China Marine Surveillance (CMS), the Fisheries Law Enforcement Command (FLEC), the China Coast Guard, the Maritime Safety Administration (MSA), and the Customs Anti-Smuggling Bureau. Some observers raised questions regarding the degree to which the operations of these agencies were controlled by the central government or coordinated with one another.³⁹ In March 2013,

³⁶ Brahma Chellaney, "Chellaney: China's Salami-Slicing Strategy," *WashingtonTimes.com*, August 6, 2013. A similar piece appeared as Brahma Chellaney, "China's Salami-Slicing Strategy," *The Japan Times*, July 25, 2013.

³⁷ Isabel Reynolds, "China Tests Japan on Island Claims After Philippine Success," *Bloomberg News*, August 8, 2013.

³⁸ Department of Defense, Annual Report to Congress [on] Military and Security Developments Involving the People's Republic of China 2013, p. 40.

³⁹ One set of observers, for example, states:

The conflicting mandates and lack of coordination among Chinese government agencies, many of which strive to increase their power and budget, have stoked tensions in the South China Sea. (continued...)

China announced that it was consolidating four of the five above-discussed maritime law enforcement agencies (all but the MSA) into a single Maritime Police Bureau (i.e., Coast Guard) under the State Oceanic Administration.⁴⁰ In late July, China announced that the newly consolidated Coast Guard had gone into operation.⁴¹

Some observers have speculated that the consolidation of the four agencies into a new Coast Guard could promote the professionalization of China's maritime law enforcement personnel and thereby reduce the risk of accidents that could lead to incidents. Other observers have questioned whether the consolidation will lead to a reduction in tensions. One Chinese observer was quoted as saying that as a result of the consolidation, the formerly separate maritime law enforcement agencies "that were not allowed to be equipped with weapons can be armed now.... The new agency will also make our law enforcement more powerful." A July 27, 2013, press report stated:

China launched its revamped coast guard last week and immediately sent four ships, emblazoned with the new red, white and blue logo, to patrol waters off disputed islands in the nearby East China Sea.

(...continued)

Repeated proposals to establish a more centralised mechanism have foundered while the only agency with a coordinating mandate, the foreign ministry, does not have the authority or resources to manage other actors. The Chinese navy's use of maritime tensions to justify its modernisation, and nationalist sentiment around territorial claims, further compound the problem. But more immediate conflict risks lie in the growing number of law enforcement and paramilitary vessels playing an increasing role in disputed territories without a clear legal framework....

China's maritime policy circles use the term "Nine dragons stirring up the sea" to describe the lack of coordination among the various government agencies involved in the South China Sea. Most of them have traditionally been domestic policy actors with little experience in foreign affairs. While some agencies act aggressively to compete with one another for greater portions of the budget pie, others (primarily local governments) attempt to expand their economic activities in disputed areas due to their single-minded focus on economic growth. Yet despite the domestic nature of their motivations, the implications of their activities are increasingly international.

(International Crisis Group, *Stirring Up the South China Sea ([Part] I)*, Asia Report Number 223, April 23, 2012, executive summary. See also pp. 8-9, 12-13, 19-22, 40-41.)

⁴⁰ See, for example, Li Mingjiang and Zhang Hongzhou, "Restructuring China's Maritime Law Enforcement: Impact on Regional Security," *RSIS Commentaries*, No. 050/2013, April 1, 2013; Lyle J. Morris, "Taming the Five Dragons? China Consolidates its Maritime Law Enforcement Agencies," *China Brief*, March 28, 2013: 8-10; Wang Qian, "Meng Named Head of Maritime Police Bureau," *ChinaDaily.com*, March 19, 2013; Julian Ryall, "China's Maritime Enforcement Plan 'A Threat' to Japan," *South China Morning Post*, March 12, 2013; Andrew Erickson and Gabe Collins, "New Fleet on the Block: China's Coast Guard Comes Together," *China Real Time Report* (http://blogs.wsj.com/chinarealtime), March 11, 2013; "Nation Merging Maritime Patrol Force," *China.org.cn*, March 11,2013; "China Stremlines Maritime Law Enforcement Amid Island Disputes," *Bloomberg News*, March 10, 2013; Agence France-Presse, "China to Unify Marine Bodies Amid Disputes," *SpaceDaily.com*, March 10, 2013; Xinhua, "China to Restructure Oceanic Administration, Enhance Law Enforcement," Global Times (www. globaltimes.cn), March 10, 2013.

⁴¹ "China Unveils Coast Guard To Handle Sea Conflict," DefenseNews.com (Agence France-Presse), July 23, 2013.

⁴² See Jane Perlez, "Chinese With Revamped Force, Make Presence Known in East China Sea," *New York Times*, July 27, 2013.

⁴³ James R. Holmes, "No, China's Coast Guard Won't Reduce Tensions," *TheDiplomat.com*, July 29, 2013, accessed August 9, 2013, at http://thediplomat.com/the-naval-diplomat/2013/07/29/no-chinas-coast-guard-wont-reduce-tensions/

⁴⁴ "China Unveils Coast Guard To Handle Sea Conflict," *DefenseNews.com (Agence France-Presse)*, July 23, 2013.

The message was clear: China planned to use the new unified paramilitary vessels to keep pressure on Japan over the sovereignty of the tiny islands, an issue that has riled relations between the two countries.

At the same time as the newly designated coast guard vessels appeared in the waters on Wednesday, China sent a turboprop early-warning aircraft through international airspace between the islands of Okinawa and Miyako, an area where Japan said Chinese planes had not flown before. The Japanese called the flight by the Y-8 aircraft the latest in a series of provocations aimed at forcing concessions from Japan, which administers the disputed islands, known as Diaoyu in China and Senkaku in Japan.

The merger of four Chinese maritime units into one superagency was announced in March. The actual creation of the new force has been nervously awaited in the Asia Pacific region as another sign of China's fast-growing maritime capability and its determination to enforce claims in the South China Sea, as well as the East China Sea.⁴⁵

The former CMS, FLEC, and MSA fleets reportedly are being modernized rapidly, and some of the newest ships operated by these agencies are relatively large. ⁴⁶ One new ship, for example, has a displacement of 5,400 tons, making it larger than a U.S. Navy frigate or a U.S. Coast Guard National Security Cutter. ⁴⁷

Some observers view China's use of these ships rather than PLAN ships as reflecting a desire by China to defend its claims in a non-aggressive manner, and to reduce the chances of an incident turning into a greater crisis or conflict. Another perspective is that China's use of these ships, rather than PLAN ships, is simply a consequence of China's view that the territories in question belong to China, and are thus most appropriately administered by internal law enforcement assets.

In the next decade, an expanded and modernized force of civilian maritime ships will afford China the capability to more robustly patrol its territorial claims in the ECS and SCS. China is continuing with the second half of a modernization and construction program for its maritime law enforcement [MLE] agencies. The first half of this program, from 2004-2008, resulted in the addition of almost 20 ocean-going patrol ships for the CMS (9), Bureau of Fisheries (BOF) (3), Maritime Safety Administration (MSA) (3), and China Coast Guard (2). The second half of this program, from 2011-2015, includes at least 30 new ships for the CMS (23), BOF (6), and MSA (1). Several agencies have also acquired ships that were decommissioned from the PLA Navy. Some old patrol ships will be decommissioned during this period. In addition, MLE agencies will likely build more than 100 new patrol craft and smaller units, both to increase capability and to replace old units. Overall, CMS total force level is expected to increase 50 percent by 2020 and BOF by 25 percent. MSA. China Coast Guard, and Maritime Customs force levels will probably remain constant, but with larger and more capable units replacing older, smaller units. Some of these ships will have the capability to embark helicopters, a capability that only a few MLE ships currently have. The enlargement and modernization of China's MLE forces will improve China's ability to enforce its maritime sovereignty.

(Department of Defense, Annual Report to Congress [on] Military and Security Developments Involving the People's Republic of China 2013, p. 40.)

4

⁴⁵ See Jane Perlez, "Chinese With Revamped Force, Make Presence Known in East China Sea," *New York Times*, July 27, 2013.

⁴⁶ DOD states that

⁴⁷ For a review of the ships operated by these agencies, see Trefor Moss, "China's Other Navies," *Jane's Defence Weekly*, July 11, 2012: 28-29, 31-32. For an in-depth survey, see Lyle J. Goldstein, *Five Dragons Stirring Up the Sea, Challenge and Opportunity in China's Improving Maritime Enforcement Capabilities*, Newport (RI), Naval War College, China Maritime Studies Institute, China Maritime Study Number 5, April 2010, 39 pp. See also Lyle Goldstein, "Non-Military Escalation: China Cultivates New Heft in Civil Maritime Forces," *China Brief*, November 30, 2012: 11-15.

(In that connection, it can be noted that Japan uses Japan Coast Guard vessels to enforce its control of waters surrounding the Senkaku Islands.) Another observer, offering a more critical view, stated that the CMS had become "a full-time maritime sovereignty harassment organization."

China's use of paramilitary maritime law enforcement ships rather than PLAN ships could pose a dilemma for other countries in the region who do not have equivalent ships in their own maritime forces; for those countries, the only ships available to send out in response to the deployment of Chinese paramilitary law enforcement ships might be regular navy ships, in which case sending them out might leave those other countries vulnerable to the accusation that they were escalating the crisis.⁴⁹

A March 27, 2013, press report states:

A host of Chinese agencies with innocuous titles—the Maritime Safety Administration, the Fisheries Law Enforcement Command, the State Oceanic Administration—have become stealth warriors in Beijing's campaign to press its territorial claims in Asian waters....

"It is a brilliant strategy by China to establish their control over an area without firing a single shot," said Stephanie Kleine-Ahlbrandt, head of the Beijing office of the International Crisis Group, a think tank that works on conflict resolution....

The game is to deploy civilian agencies on the front lines, giving the military plausible deniability and allowing China to avoid serious repercussions....

Not deadly, but perhaps more effective. In April, Chinese marine surveillance and fisheries command ships sailed into what is known as Scarborough Shoal to prevent the Philippine navy from arresting Chinese fishermen accused of poaching protected species. The Chinese vessels never left and have in effect blocked Philippine fishermen from a lagoon they have fished for generations. The shoal lies about 150 miles off the Philippine coast and more than 500 miles southeast of Hainan, China's southernmost island.

-

Employing non-navy assets in clashes over territory reveals a sophisticated, methodical strategy for securing China's maritime claims. The use of non-military means eschews escalation while ensuring that disputes remain localized. Specifically, it deprives the United States and other outside powers the rationales to step in on behalf of embattled capitals in the region.

At the same time, noncombat ships empower Beijing to exert low-grade but unremitting pressure on rival claimants to South China Sea islands and waters. Constant patrols can probe weaknesses in coastal states' maritime-surveillance capacity while testing their political resolve. Keeping disputes at a low simmer, moreover, grants China the diplomatic initiative to turn up or down the heat as strategic circumstances warrant.

(Toshi Yoshihara, "War By Other Means: China's Political Uses of Seapower," *The Diplomat* (http://thediplomat.com), September 26, 2012. See also Trefor Moss, "China's Not-So-Hard Power Strategy," *The Diplomat* (http://thediplomat.com), June 28, 2012; "China's Great White Fleet—Will China's Secret Fleet Soon Outnumber The US Navy?" Forbes (www.forbes.com), June 19, 2012; Trefor Moss, "China's Other Navies," *Jane's Defence Weekly*, July 11, 2012: 28-29, 31-32. James R. Holmes, "China's Small Stick Diplomacy," *The Diplomat* (http://thediplomat.com), May 21, 2012, accessed October 3, 2012, at http://thediplomat.com/2012/05/21/chinas-small-stick-diplomacy/.)

⁴⁸ U.S. Navy Captain James Fanell, speaking in a personal capacity at a conference in San Diego on January 31, 2013, as quoted in David Lague, "China Navy Seeks to 'Wear Out' Japanese Ships in Disputed Waters," *Reuters* (*www.reuters.com*), March 6, 2013.

⁴⁹ One observer states:

"If the Chinese had come into the Scarborough Shoal with their navy, the whole world would have gone crazy. It would scare the hell out of the neighbors and justify the U.S. going in," said Bonnie Glaser, a military analyst with the Washington-based Center for Strategic and International Studies. The U.S. is fumbling to meet the challenge, she said: "It is not like we can send our own Coast Guard to the South China Sea." ⁵⁰

One DOD official stated on January 31, 2013:

The PLA Navy's civil proxy, an organization called "China Marine Surveillance," has escalated a focused campaign since 2008 to gain Chinese control of the near seas, and they now regularly challenge the exclusive economic zone resource rights that South Korea, Japan, the Philippines, Malaysia, Brunei, Indonesia, and Vietnam once thought were guaranteed to them by the United Nations Convention on the Law of the Sea.

If you map out their harassments you will see they form a curved front that has over time expanded out against the coasts of China's neighbors, becoming the infamous "nine dash line" plus the entire East China Sea.

To put it another way, we do not see incidents or controversies around Chinese platforms off the coast of Guangzhou or Shanghai. No. China is negotiating for control of other nations' resources off their coasts. "What's mine is mine, and we'll negotiate what's yours."

China now has eight military installations on seven reefs in the Spratly Islands including one they seized 115 miles off the Philippine Coast.

And China Marine Surveillance cutters now regularly patrol the entire region.

Incidentally, unlike U.S. coast guard cutters, Chinese marine surveillance cutters have no other mission but to harass other nations into submitting to China's expansive claims. Mundane maritime government tasks like search-and-rescue, regulating fisheries, ice breaking and criminal law enforcement are handled by other agencies.

China Marine Surveillance is a full-time maritime sovereignty harassment organization, and they are still building their large cutters at an astonishing rate. By their own count, China Maritime Surveillance has tripled its patrols in the South China Sea since 2008.

I've just used the words "expand" and "expansive" and I know that's controversial for some in this room. And it even feeds the caricature of Department of Defense promotion of the quote-unquote "China Threat Theory."

But for those of us who have watched this on a daily basis over the last decade, there's no better description for what China's been doing.

The People's Republic of China's presence in the southern China sea prior to 1988 was nearly zero.

Now, in 2013, they literally dominate it. They are taking control of maritime areas that have never before been administered or controlled in the last 5,000 years by any regime called "China". And the PRC is now doing it in an area up to 900 miles from the Mainland, and up to dozens of miles off the coasts of other nations.

⁵⁰ Barbara Demick, "China Wages Stealth War In Asia Waters," Los Angeles Times, March 27, 2013: 1.

In my opinion, China is knowingly, operationally and incrementally seizing maritime rights of its neighbors under the rubric of a maritime history that is not only contested in the international community, but has largely been fabricated by Chinese government propaganda bureaus in order to quote-unquote "educate" the populace about China's "rich maritime history" clearly as a tool to help sustain the Party's control.

Last year's Scarborough Shoals seizure typifies the confrontations that China is having with its neighbors. It's one that exhibited all the common characteristics of China's aggression. First, they are initiated by the egregious conduct of China's actors – sometimes the Chinese government, sometimes private entities. At Scarborough Reef, Chinese fishermen were excavating live coral and harvesting endangered species, including giant clams.

Second, Chinese official spokesmen will issue fabricated stories to explain the incidents; in the case of Scarborough, the Ministry of Foreign Affairs spokesman said the "Chinese fishermen were seeking refuge from storms."

Simply not true.

You can Google the weather that day: winds 5-10 knots, seas less than two feet, sunny, there were no thunderstorms.

Third, China bullies its adversaries, linking it to a variety of unconnected trade and economic issues while insisting it remain bilateral.

Fourth, China states a claim that is unsupported by documentation, leaves out evidence, and ignores other narratives.

Fifth, and increasingly problematic, the PLA Navy is always looming in the background, just over the horizon, ready for combat, if any of China's adversaries are foolish enough to offer it. The PLA Navy is now active throughout the South and East China Seas, 365 days a year.⁵¹

Another observer states that

In [the Scarborough Shoal] incident [of April 2012], China chose to confront the Philippines through unarmed and lightly armed surveillance, fisheries and law-enforcement ships. This fits China's preferred narrative: navies fight for disputed objects, while non-military vessels exercise jurisdiction. Rather than admit that the South China Sea's islands and waters are contested—thus granting fellow claimants a modicum of legitimacy—China behaves as though its sovereignty is fact. Accordingly, the leadership typically holds military might in reserve as a "recessed" deterrent or coercive option. Southeast Asian states know that vastly superior power waits over the horizon and will be deployed if they defy China's wishes. Beijing may believe it has found a winning formula in this "small-stick diplomacy." It has applied similar methods in the Senkaku/Diaoyu Islands dispute with Japan, and has thus far refrained from using the "big stick" of its naval force. ⁵²

⁵¹ Transcript of remarks by Captain James Fanell, Deputy Chief of Staff for Intelligence and Information Operations, U.S. Pacific Fleet, January 31, 2013, accessed May 16, 2013, at http://www.china-business-intelligence.com/content/transcript-remarks-capt-james-fanell-pacfleet. Fanell was speaking in San Diego at an annual defense conference called AFCEA West that organized by the U.S. Naval Institute and AFCEA (the Armed Forces Communications and Electronics Association).

⁵² James R. Holmes. A Competitive Turn: How Increased Chinese Maritime Actions Complicate U.S. Partnerships, Washington, Center for a New American Security, December 2012, East and South China Sea Bulletin 7, pp. 2-3, (continued...)

Another set of observers states:

Recent actions by China's non-military law enforcement vessels pose one of the most immediate threats to peace and stability in the Asia-Pacific region. Although the high-end capabilities of the People's Liberation Army (PLA) preoccupy U.S. strategists and planners, Beijing is actively deploying ships from its maritime agencies to forcefully advance sovereignty claims in waters currently outside its administrative control. To this end, Chinese maritime law enforcement ships have been harassing legitimate foreign commercial and military vessels, occupying waters that surround disputed land features and making provocative incursions into the territorial waters of neighboring states. China's willingness to use these vessels in assertive ways presents a fundamental evolution in Beijing's efforts to redraw the geographic boundaries of East Asia. The United States, together with its allies and partners, will need a new strategic approach to meet this emerging challenge. At stake are U.S. national interests in the maintenance of peace and stability, respect for international law, freedom of navigation and unimpeded lawful commerce....

Chinese strategists have traditionally seen non-military maritime vessels as a buffer between navies that helps avert crises by reducing the presence of naval forces and the likelihood of navy-on-navy accidents and incidents. From this vantage point, coast guard-like forces are stabilizing insofar as they serve to prevent escalation, while also dampening regional concerns about the naval threat posed by a rising China. Western analysts have likewise noted that coast guards can contribute to regional security by participating in confidence building measures and facilitating cooperative maritime activities that address transnational issues including piracy, narcotics and trafficking in persons.

Neither of these sanguine views, however, accurately depicts the dominant trends in East Asia today. Rather than contributing to regional peace and security, the actions of China's maritime agencies are destabilizing and instead increase the likelihood of war in the region. Through a variety of means, China has been increasingly willing and able to use non-military vessels to advance its sovereignty claims in the East and South China Seas. In local crises on China's periphery—with the likes of Vietnam, the Philippines, and Japan—maritime law enforcement vessels have played a leading role as the tip of the spear of Chinese coercion.

Two simultaneous trends are particularly destabilizing. First, vessels from China's maritime agencies are challenging the administrative status quo of disputed rocks and islands. In instances where maritime rights and sovereignty claims are often derived from de facto administration and presence, Beijing is using non-military maritime vessels either to control disputed territories (so as to assert Chinese sovereignty) or to disrupt the administrative activities of other regional powers (which creates on-the-ground disputes where none previously existed).

The second disquieting trend is that, although lightly armed or unarmed, Chinese maritime vessels are often coupled with PLAN capabilities over the horizon. By using "non-military" vessels to engage in military coercion, China is increasing the likelihood of escalation as well as the speed with which it could occur. At the same time, the increased activity and assertiveness of Chinese maritime vessels are ultimately provoking military responses from regional powers to repel and deter Chinese incursions - which contradicts Chinese arguments that these forces serve to keep military forces at bay.

(...continued)

accessed March 25, 2012, at http://www.cnas.org/files/documents/flashpoints/ CNAS_bulletin_Holmes_ACompetitiveTurn.pdf.

Taken together, these trends are creating a regional security environment in which sovereignty disputes are intensifying and becoming more militarized.⁵³

Although China often uses paramilitary maritime law enforcement agency ships to assert and defend its claims in the SCS and ECS, China sometimes uses regular navy ships (i.e., PLAN ships) to conduct activities (such as exercises) that appear to some observers to be intended, at least in part, at asserting and defending China's claims.⁵⁴

Fishing Vessels

Some observers believe China also uses civilian fishing ships to assert and defend its maritime territorial claims. One observer states that:

the Chinese fishing fleet acted as an unofficial auxiliary to Beijing's policy at Scarborough Shoal, an atoll within the Philippine Exclusive Economic Zone (EEZ). Where fishing craft go, government ships follow as protectors. In April [2012], a Philippine Navy frigate apprehended Chinese boats for poaching at Scarborough Shoal, prompting nearby ships from China's "dragons"—the China Marine Surveillance Force and kindred coast-guard-like agencies—to respond. Weeks of standoff ensued with Manila ultimately withdrawing its assets from the atoll, leaving China holding the contested real estate. 55

Another observer states that "Chinese fishing boats operate as an arm of China's local authorities and national government. They are permitted to act with impunity against foreign fishermen in waters claimed by China. Chinese fishing boat captains can do virtually anything and not fear punishment." ⁵⁶

Reported "Cabbage Strategy"

One Chinese official has reportedly referred an approach for defending and advancing China's maritime territorial claims in the South China Sea as a "cabbage strategy." One set of observers states:

After successfully seizing control of Scarborough Shoal, Chinese experts praised the operation as an adroit exercise of Chinese power to defend Chinese sovereignty and territorial integrity. In recent weeks, some voices have called for the application of the

⁵³ Zachary M. Hosford and Ely Ratner, *The Challenge of Chinese Revisionism: The Expanding Role of China's Non-Military Maritime Vessels*, Washington, Center for a New American Security, February 1, 2013, East and South CHina Sea Bulletin 8, 8 pp., accessed March 25, 2013, at http://www.cnas.org/files/documents/publications/CNAS Bulletin HosfordRatner ChineseRevisionism.pdf.

⁵⁴ See, for example, Calum MacLeod and Oren Dorell, "Chinese Navy Makes Waves in South China Sea," *USA Today (www.usatoday.com)*, March 27, 2013; Jeremy Page, "Chinese Ships Approach Malaysia," *Wall Street Journal*, March 28, 2013: 8; Peter Mattis, "South Sea Fleet Exercises Shine Spotlight on Tensions," *China Brief*, March 28, 2013: 1-2.

⁵⁵ James R. Holmes. *A Competitive Turn: How Increased Chinese Maritime Actions Complicate U.S. Partnerships*, Washington, Center for a New American Security, December 2012, East and South China Sea Bulletin 7, p. 1, accessed March 25, 2012, at http://www.cnas.org/files/documents/flashpoints/CNAS_bulletin_Holmes_ACompetitiveTurn.pdf. See also James R. Holmes, "China's Small Stick Diplomacy," *The Diplomat* (http://thediplomat.com), May 21, 2012, accessed October 3, 2012, at http://thediplomat.com/2012/05/21/chinas-small-stick-diplomacy/; Jens Kastner, "China's Fishermen Charge Enemy Lines," *Asia Times Online* (www.atimes.com), May 16, 2012.

⁵⁶ Carlyle A. Thayer, "Paracel Island: Chinese Boats Attack Vietnamese Fishing Craft," Thayer Consultancy Background Brief, May 28, 2013, p. 1.

successful strategy to Second Thomas Shoal. Chinese Air Force Major General Zhang Zhaozhong, a nationalistic pundit who regularly appears on Chinese television talk shows, proposed a "cabbage" strategy to deal with Second Thomas Shoal in which the Chinese would surround the shoal in layers of Chinese ships, with fishing vessels in the inner layers, surrounded by civilian maritime vessels and navy ships in the outer layers. The goal of such a strategy would be to compel the Philippine marines deployed on the Shoal to abandon the grounded vessel for lack of sustenance (Malaya, June 5).⁵⁷

Another observer states that

on May 28, 2013, the China Daily Mail published a story entitled "China boasts of strategy to 'recover' islands and reefs occupied by Philippines" based on the TV interview of PLA Maj. Gen. Zhang Zhaozhong. Here are excerpts of that interview:

"What one has stolen has to be returned. What shall we do to counter those rude and barbarian acts of the Philippines? We have begun to take measures to seal and control the areas around the Huangyan Island (Scarborough shoal). In and around the area, fishing administration ships and marine surveillance ships conduct patrols while, in the outer ring, there are navy warships. The island is thus wrapped layer by layer like a cabbage, which is referred to as China's cabbage strategy."

"To enter the shoal the Philippines must first ask permission from our navy ships to enter and then again from the fishery administration ships and marine surveillance ships. That way, our fishermen can carry on safely as China's marine rights, interests and sovereignty are safeguarded." Zhaozhong adds:

"We should do more such things in the future. If we carry out the 'cabbage' strategy, you [Philippines] will not be able to send food and drinking water onto the islands. Without supply, the troops stationed there will leave the islands. Once they do, they will never be able to come back. We have to grab the right timing to do them. Over the past few years, we've had a number of achievements at the Nansha Islands (the Spratly Islands), the greatest of which I think have been on the Huangyan Island (Scarborough), Meiji Reef (Mischief Reef) and Ren'ai Shoal (Second Thomas Shoal or Ayungin)."

"We have gained satisfactory experience on ways to recover the islands and reefs and defend them. For the Nansha and Xisha (Paracel) Islands, we have established Sansha City to administrate them. The next step will be to strengthen power and authority by enforcing our laws in our conduct of public administration. The next step shall be the vigorous development of the economy: tourism, marine fishery and marine protection."

Possible Accelerated Pace of Actions

At least one observer perceives that China may be accelerating the pace of its actions for defending and advancing its claims in the South China Sea. This observer states that

_

⁵⁷ Bonnie S. Glaser and Alison Szalwinski, "Second Thomas Shoal Likely the Next Flashpoint in the South China Sea," *China Brief*, June 21, 2013, accessed August 9, 2013, at http://www.jamestown.org/programs/chinabrief/single/? tx_ttnews%5D=41054&tx_ttnews%5BbackPid%5D=25&cHash=6580ce14cee5ac00501d5439f3ee3632#.UdBFf8u9KSM.

Beijing has grown impatient to settle matters on its terms, to the extent of junking the leisurely, relatively low-key "small-stick" approach that held such promise.

The leadership now appears ready to accept the diplomatic blowback that may come from deploying fighting ships alongside the unarmed maritime-surveillance vessels that execute small-stick diplomacy....

So much for China's accomplishing its goals without looking like a regional bully. But this wouldn't be the first time Beijing has aborted a fruitful diplomatic initiative for reasons that remain a mystery....

But who's to say the forceful approach won't work, even though China now glowers rather than smiles at its neighbors? Effrontery such as the cabbage strategy occasions barely a murmur among commentators these days. The press thrives on novelty. Run-ins over East Asian islets and shoals are no longer novel. They're routine. And that's precisely the point for Beijing: its efforts to enforce "indisputable sovereignty" are no longer that newsworthy.⁵⁸

Two things stand out from China's recent conduct in the South China Sea. One, China's leaders are men in a hurry. They mean to settle the disputes over the islets, shoals, and reefs dotting that troubled waterway, and they mean to do so soon. To all appearances, they have resolved to settle the territorial disputes through unilateral fiat. They are positioning superior might near contested geographic features and daring weaker coastal states or their allies—read America—to do anything about it.

If patience is a virtue, it's one that's conspicuously absent in Beijing of late.

And two, the leadership may get its way despite jettisoning its promising venture in "small-stick diplomacy." That's my term for the practice of deploying unarmed law-enforcement vessels, not men-of-war, to police contested waters as though by right. But if reports circulating in the Philippine press are accurate, Beijing has added naval muscle to its policy mix. For instance, it has stationed a frigate at Scarborough Shoal to help shoo away Philippine mariners. Encasing the disputed atoll in a "cabbage" of hulls represents a break with the methodical, relatively low-key strategy of recent years.

To its small stick, China's leadership has added the big stick manifest in People's Liberation Army Navy warships. The result: a composite variety of sea power uniting military and nonmilitary shipping to preside over Chinese-claimed waters. And it's not just government shipping. China has long regarded nongovernmental vessels, notably the fishing fleet, as an unofficial naval auxiliary. There's a national fleet for you.

And who's to gainsay this approach? Despite Beijing's effrontery (and the diplomatic and military blowback imperiousness typically begets), a new norm may be settling across maritime Southeast Asia. And a new norm is precisely the goal. In this brave new world, Chinese seafarers will ply waters that have supposedly belonged to China for centuries. It will be workaday routine, furthermore, for Beijing to make—and enforce—the rules whereby shipping and aircraft pass through Southeast Asian seas and skies, and stipulating what they may do during transit. The South China Sea will be a commons no more; it will be a Chinese preserve.

Should this big/small-stick diplomacy take effect, each encounter—each Scarborough Shoal, or Second Thomas Reef, or what have you—will occasion less and less buzz in press or diplomatic circles. Such controversies will recede into background noise. Think about it. Last year Scarborough Shoal dominated headlines for weeks on end. How much have you read in press reporting about the escalation represented by Beijing's cabbage strategy? Precious little, unless you're among the doughty few who frequent the Philippine Star or similar outlets.

Increasingly, then, crickets chirp, as China poaches not just islets and rocks but huge swathes of its neighbors' exclusive economic zones. Such affronts are less and less newsworthy—and that's just how Beijing wants it. Absent any popular or political impetus, there's little to bestir rival seafaring (continued...)

_

⁵⁸ James R. Holmes, "China's New Naval Theorist," *The Diplomat*, July 11, 2013, accessed August 9, 2013, at http://thediplomat.com/the-naval-diplomat/2013/07/11/chinas-new-naval-strategist/. A week earlier, this same observer similarly stated:

U.S. Position on These Issues

Some Key Elements

The U.S. position on territorial and EEZ disputes in the Western Pacific (including those involving China) includes the following elements, among others:

- The United States does not take a position regarding competing territorial claims over land features.
- Territorial disputes should be resolved peacefully, without coercion, intimidation, threats, or the use of force.
- Claims of territorial waters and EEZs should be consistent with customary international law of the sea, as reflected in UNCLOS, and must therefore, among other things, derive from land features.
- The United States has a national interest in the preservation of freedom of navigation as recognized in customary international law of the sea and reflected in UNCLOS.
- The United States, like most other countries, believes that coastal states under UNCLOS have the right to regulate economic activities in their EEZs, but do not have the right to regulate foreign military activities in their EEZs.

U.S. Navy ships carry out operational assertions of navigational rights as part of the U.S. Freedom of Navigation (FON) program for challenging maritime claims that the United States believes to be inconsistent with international law.⁵⁹ The Department of Defense's (DOD's) record of "excessive maritime claims that were challenged by DOD operational assertions and activities" in FY2012 includes a listing for multiple challenges that were conducted to challenge Chinese claims relating to "Jurisdiction over airspace above the exclusive economic zone (EEZ); domestic

(...continued)

powers to take forceful countermeasures.

(James Holmes, "China's New Normal in the South China Sea," China US Focus, July 4, 2013, accessed August 9, 2013, at http://www.chinausfocus.com/foreign-policy/chinas-new-normal-inthe-south-china-sea/)

U.S. Naval forces engage in Freedom of Navigation operations to assert the principles of International Law and free passage in regions with unlawful maritime sovereignty claims. FON operations involve naval units transiting disputed areas to avoid setting the precedent that the international community has accepted these unlawful claims. ISO coordinates DOS clearance for FON operations.

(Source: State Department website on military operational issues, accessed March 22, 2013, at http://www.state.gov/t/pm/iso/c21539.htm. See also the web page posted at http://www.state.gov/e/ oes/ocns/opa/maritimesecurity/index.htm.)

A DOD list of DOD Instructions (available at http://www.dtic.mil/whs/directives/corres/ins1.html) includes a listing for DOD Instruction C-2005.01 of October 12, 2005, on the FON program, and states that this instruction replaced an earlier version of the document dated June 21, 1983. The document itself is controlled and not posted at the website. A website maintained by the Federation of American Scientists (FAS) listing Presidential Decision Directives (PDDs) of the Clinton Administration for the years 1993-2000 (http://www.fas.org/irp/offdocs/pdd/index.html) states that PDD-32 concerned the FON program. The listing suggests that PDD-32 was issued between September 21, 1994 and February 17, 1995.

⁵⁹ The State Department states that:

law criminalizing survey activity by foreign entities in EEZ; [and] prior permission required for innocent passage of foreign military ships through territorial sea."60

Position Regarding Territorial Disputes in SCS

On August 3, 2012, the State Department issued the following press statement on the United States position regarding maritime territorial disputes in the SCS:

As a Pacific nation and resident power, the United States has a national interest in the maintenance of peace and stability, respect for international law, freedom of navigation, and unimpeded lawful commerce in the South China Sea. We do not take a position on competing territorial claims over land features and have no territorial ambitions in the South China Sea; however, we believe the nations of the region should work collaboratively and diplomatically to resolve disputes without coercion, without intimidation, without threats, and without the use of force.

We are concerned by the increase in tensions in the South China Sea and are monitoring the situation closely. Recent developments include an uptick in confrontational rhetoric, disagreements over resource exploitation, coercive economic actions, and the incidents around the Scarborough Reef, including the use of barriers to deny access. In particular, China's upgrading of the administrative level of Sansha City and establishment of a new military garrison there covering disputed areas of the South China Sea run counter to collaborative diplomatic efforts to resolve differences and risk further escalating tensions in the region.

The United States urges all parties to take steps to lower tensions in keeping with the spirit of the 1992 ASEAN Declaration on the South China Sea and the 2002 ASEAN-China Declaration on the Conduct of Parties in the South China Sea. We strongly support ASEAN's efforts to build consensus on a principles-based mechanism for managing and preventing disputes. We encourage ASEAN and China to make meaningful progress toward finalizing a comprehensive Code of Conduct in order to establish rules of the road and clear procedures for peacefully addressing disagreements. In this context, the United States endorses the recent ASEAN Six-Point Principles on the South China Sea.

We continue to urge all parties to clarify and pursue their territorial and maritime claims in accordance with international law, including the [United Nations] Law of the Sea Convention. We believe that claimants should explore every diplomatic or other peaceful avenue for resolution, including the use of arbitration or other international legal mechanisms as needed. We also encourage relevant parties to explore new cooperative arrangements for managing the responsible exploitation of resources in the South China Sea.

As President Obama and Secretary Clinton have made clear, Asia-Pacific nations all have a shared stake in ensuring regional stability through cooperation and dialogue. To that end, the United States actively supports ASEAN unity and leadership in regional forums and is undertaking a series of consultations with ASEAN members and other nations in the region to promote diplomatic solutions and to help reinforce the system of rules, responsibilities and

⁶⁰ U.S. Department of Defense (DOD) Freedom of Navigation (FON) Report for Fiscal Year (FY) 2012, January 3, 2013, accessed March 22,2 013, at http://policy.defense.gov/Portals/11/Documents/gsa/cwmd/FY2012%20DOD%20Annual%20FON%20Report.pdf. Similar reports for prior fiscal years are posted at http://policy.defense.gov/OUSDPOffices/ASDforGlobalStrategicAffairs/CounteringWeaponsofMassDestruction/FON.aspx.

norms that underpins the stability, security and economic dynamism of the Asia-Pacific region.⁶¹

A June 5, 2013, press report stated:

The U.S. will oppose moves by any country to seize control of disputed areas in the South China Sea by force, the top American military commander in the Pacific said Wednesday [June 5], adding that rival claimants might need to seek compromises to resolve the feud over potentially oil-rich territories.

Adm. Samuel Locklear, commander of U.S. Pacific Command, did not mention any country by name, but China's increasingly aggressive claims to disputed islands have triggered worries about confrontations with others including the Philippines, Vietnam, Malaysia and Brunei.

"We will oppose the change of status quo by force by anyone," Locklear told reporters during a visit to Malaysia. "We need to retain the status quo until we get to a code of conduct or a solution by party nations that is peacefully accepted." 62

Position Regarding Coastal State's Rights in Its EEZ

Regarding a coastal state's rights within its EEZ, Scot Marciel, then-Deputy Assistant Secretary, Bureau of East Asian and Pacific Affairs, stated the following as part of his prepared statement for a July 15, 2009, hearing before the East Asian and Pacific Affairs subcommittee of the Senate Foreign Relations Committee:

I would now like to discuss recent incidents involving China and the activities of U.S. vessels in international waters within that country's Exclusive Economic Zone (EEZ). In

- Testimony [prepared statement] of Kurt Campbell, Assistant Secretary of State Bureau of East Asian and Pacific Affairs, U.S. Department of State, Before the Senate Foreign Relations Committee, Subcommittee on East Asian and Pacific Affairs, September 20, 2012, [on] Maritime Territorial Disputes and Sovereignty Issues in Asia, p. 4;
- Secretary of State Clinton's remarks at the ASEAN Regional Forum in Phnom Penh, Cambodia, on July 12, 2012, available online at http://www.state.gov/secretary/rm/2012/07/194987.htm;
- the statement issued by the State Department on July 22, 2011, available online at http://www.state.gov/secretary/rm/2011/07/168989.htm;
- Secretary of State Hillary Clinton's statement of July 22, 2011, available online at http://translations.state.gov/st/english/texttrans/2011/07/ 20110723125330su0.9067433.html#axzz26O0bbCWG;
- Secretary of Defense Robert Gates' remarks at a meeting of defense ministers from ASEAN member states and additional countries on October 12, 2010, available online at http://www.defense.gov/transcripts/transcript.aspx?transcriptid=4700;
- Secretary of State Clinton's remarks at the National Convention Center in Hanoi, Vietnam, on July 23, 2010, available online at http://www.state.gov/secretary/rm/2010/07/145095.htm;
- the prepared statement of Scot Marciel, Deputy Assistant Secretary, Bureau of East Asian and Pacific Affairs, before the Subcommittee on East Asian and Pacific Affairs of the Senate Foreign Relations Committee on July 15, 2009, available online at http://www.state.gov/p/eap/rls/rm/2009/07/126076.htm.

⁶¹ State Department press statement on South China Sea available online at http://www.state.gov/r/pa/prs/ps/2012/08/196022.htm. See also:

⁶² Associated Press, "US Military Commander Urges Compromise In South China Sea Claims, Opposes Change Through Force," *Washingtonpost.com*, June 5, 2013.

March 2009, the survey ship USNS Impeccable was conducting routine operations, consistent with international law, in international waters in the South China Sea. Actions taken by Chinese fishing vessels to harass the Impeccable put ships of both sides at risk, interfered with freedom of navigation, and were inconsistent with the obligation for ships at sea to show due regard for the safety of other ships. We immediately protested those actions to the Chinese government, and urged that our differences be resolved through established mechanisms for dialogue—not through ship-to-ship confrontations that put sailors and vessels at risk.

Our concern over that incident centered on China's conception of its legal authority over other countries' vessels operating in its Exclusive Economic Zone (EEZ) and the unsafe way China sought to assert what it considers its maritime rights.

China's view of its rights on this specific point is not supported by international law. We have made that point clearly in discussions with the Chinese and underscored that U.S. vessels will continue to operate lawfully in international waters as they have done in the past.⁶³

As part of his prepared statement for the same hearing, Robert Scher, then-Deputy Assistant Secretary of Defense, Asian and Pacific Security Affairs, Office of the Secretary of Defense, stated that

we reject any nation's attempt to place limits on the exercise of high seas freedoms within an exclusive economic zones [sic] (EEZ). Customary international law, as reflected in articles 58 and 87 of the 1982 United Nations Convention on the Law of the Sea, guarantees to all nations the right to exercise within the EEZ, high seas freedoms of navigation and overflight, as well as the traditional uses of the ocean related to those freedoms. It has been the position of the United States since 1982 when the Convention was established, that the navigational rights and freedoms applicable within the EEZ are qualitatively and quantitatively the same as those rights and freedoms applicable on the high seas. We note that almost 40% of the world's oceans lie within the 200 nautical miles EEZs, and it is essential to the global economy and international peace and security that navigational rights and freedoms within the EEZ be vigorously asserted and preserved.

As previously noted, our military activity in this region is routine and in accordance with customary international law as reflected in the 1982 Law of the Sea Convention.⁶⁴

As suggested by the passage above, the potential stakes for the United States of the EEZ issue are not just regional, but global: If China's position on whether coastal states have a right under UNCLOS to regulate the activities of foreign military forces in their EEZs were to gain greater international acceptance under international law, it could substantially affect U.S. naval operations not only in the SCS and ECS (see **Figure 5** for EEZs in the SCS and ECS), but around the world, which in turn could substantially affect the ability of the United States to use its military forces to defend various U.S. interests overseas.

⁶³ [Statement of] Deputy Assistant Secretary Scot Marciel, Bureau of East Asian & Pacific Affairs, U.S. Department of State, before the Subcommittee on East Asian and Pacific Affairs, Committee on Foreign Relations, United States Senate, July 15, 2009, [hearing on] Maritime Issues and Sovereignty Disputes in East Asia, p. 5.

⁶⁴ Testimony [prepared statement] of Deputy Assistant Secretary of Defense Robert Scher, Asian and Pacific Security Affairs, Office of the Secretary of Defense, before the Subcommittee on East Asian and Pacific Affairs, Senate Committee on Foreign Relations, United States Senate, July 15, 2009, [hearing on] Maritime Issues and Sovereignty Disputes in East Asia, pp. 3-4.

As shown in **Figure 6**, significant portions of the world's oceans are claimable as EEZs, including high-priority U.S. Navy operating areas in the Western Pacific, the Persian Gulf, and the Mediterranean Sea. The legal right of U.S. naval forces to operate freely in EEZ waters is important to their ability to perform many of their missions around the world, because many of those missions are aimed at influencing events ashore, and having to conduct operations from more than 200 miles offshore would reduce the inland reach and responsiveness of ship-based sensors, aircraft, and missiles, and make it more difficult to transport Marines and their equipment from ship to shore. Restrictions on the ability of U.S. naval forces to operate in EEZ waters could potentially require a change in U.S. military strategy or U.S. foreign policy goals.

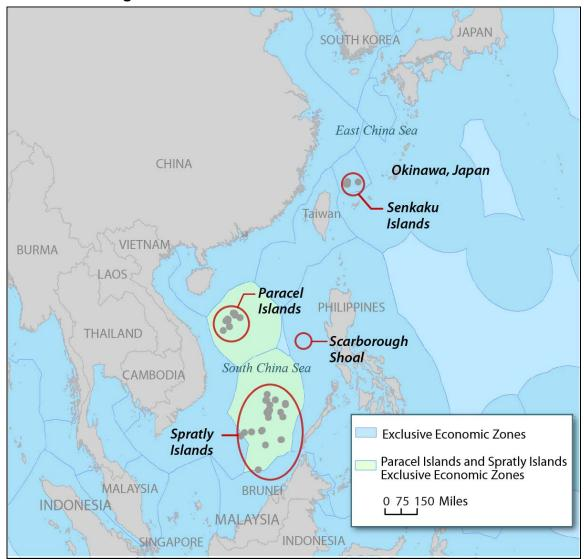


Figure 5. EEZs in South China Sea and East China Sea

Source: Map prepared by CRS using basemaps provided by Esri. EEZs are from the Flanders Marine Institute (VLIZ) (2011). Maritime Boundaries Geodatabase, version 6. Available online at http://www.vliz.be/vmdcdata/marbound.

Notes: Disputed islands have been enlarged to make them more visible.

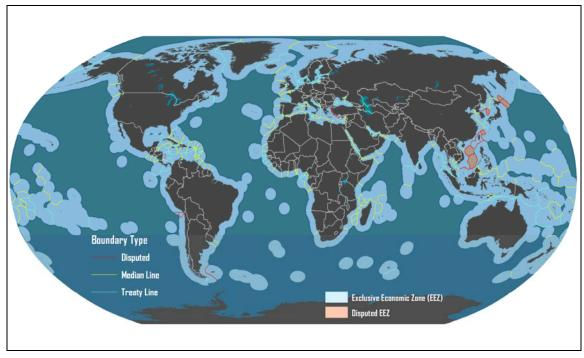


Figure 6. Claimable World EEZs

Source: Map designed by Dr. Jean-Paul Rodrigue, Department of Global Studies & Geography, Hofstra University, using boundaries plotted from Maritime Boundaries Geodatabase available online at http://www.vliz.be/vmdcdata/marbound. The map is copyrighted and used here with permission. A version of the map is available online at http://people.hofstra.edu/geotrans/eng/ch5en/conc5en/EEZ.html.

One observer states:

What makes the Chinese case so significant for U.S. interests is that the impact of our dispute with China over characterization of its EEZ could affect how *all* EEZ's are characterized everywhere around the world. By tying their legal perspective to the legal characterization of the EEZ generally, were China' perspective to become accepted, it could affect the way international law views EEZ's everywhere. Thus, inasmuch as EEZs cover more than one third of all the world's oceans and, of course, one hundred percent of all coastal regions, island regions, and many of the world's strategic chokepoints and sea lines of communication, China's legal perspectives undermine the interests of all maritime powers and the United States, as the primary guarantor of maritime security, in particular....

Although American perspectives on the law of the sea are shared by approximately 140 of the current 157 members of UNCLOS,⁶⁵ with the remainder agreeing with China to one degree or another that as coastal states they have the right to impose legal restrictions on foreign military activities in their EEZ's, we cannot take the current state for granted. Indeed, the Chinese perspective holds some attraction even among China's neighbors. Despite the fact that their governments remain among those that are on record as accepting traditional military freedoms in the EEZ, representatives from the Philippines, Indonesia, and other

⁶⁵ The figure of 157 was the number of members when this passage was written; the total subsequently grew to 162 as of September 2012. This author appears to have identified approximately 17 members of UNCLOS who do not share U.S. perspectives on the law of the sea. As noted earlier, the U.S. Navy lists 27 countries with restrictions inconsistent with UNCLOS that would limit the exercise of high seas freedoms by foreign navies beyond 12 nautical miles from the coast.

regional states sometimes quietly express general support for the Chinese perspective, if for no other reason than it could help them hold rising Chinese naval power at bay....

An arc of anti-access is developing across the southern Asian landmass from the Arabian Sea to the Sea of Japan. Of the handful of remaining states that officially maintain legal perspectives that challenge traditional military freedoms of navigation in and above the EEZ, a concentration of these states is situated along the southern coasts of Asia astride some of the most critically important sea lines of communication in the world. In this region, Iran, Pakistan, India, Bangladesh, Burma, Malaysia, China and North Korea all maintain laws that assert some right of control over foreign military activities in the EEZ. Vietnam too can be added to this list, although it has chosen to draw grossly excessive baselines, rather than to assert EEZ control as its anti-access legal method of choice. This is in addition to the occasional tacit approval for anti-access perspectives sometimes expressed by scholars and officials from the few remaining regional states not already listed here. Some of these countries have been building strong regional navies, while others have been actively seeking nuclear capacity or conventional anti-access technologies similar to China's in order to provide teeth to their legal perspectives.⁶⁶

Some observers, in commenting on China's resistance to U.S. military survey and surveillance operations in China's EEZ, have argued that the United States would similarly dislike it if China or some other country were to conduct military survey or surveillance operations within the U.S. EEZ. Skeptics of this view might argue that U.S. policy accepts the right of other countries to operate their military forces freely in waters outside the 12-mile U.S. territorial waters limit, and that the United States during the Cold War acted in accordance with this position by not interfering with either Soviet ships (including intelligence-gathering vessels known as AGIs)⁶⁷ that operated close to the United States or with Soviet bombers and surveillance aircraft that periodically flew close to U.S. airspace. The U.S. Navy states that

When the commonly recognized outer limit of the territorial sea under international law was three nautical miles, the United States recognized the right of other states, including the Soviet Union, to exercise high seas freedoms, including surveillance and other military operations, beyond that limit. The 1982 Law of the Sea Convention moved the outer limit of the territorial sea to twelve nautical miles. In 1983, President Reagan declared that the United States would accept the balance of the interests relating to the traditional uses of the oceans reflected in the 1982 Convention and would act in accordance with those provisions

During the Cold War it was hard for an American task force of any consequence to leave port without a Soviet "AGI" in trail. These souped-up fishing trawlers would shadow U.S. task forces, joining up just outside U.S. territorial waters. So ubiquitous were they that naval officers joked about assigning the AGI a station in the formation, letting it follow along—as it would anyway—without obstructing fleet operations.

AGIs were configured not just to cast nets, but to track ship movements, gather electronic intelligence, and observe the tactics, techniques, and procedures by which American fleets transact business in great waters.

(James R. Holmes, "China's Small Stick Diplomacy," *The Diplomat* (http://thediplomat.com), May 21, 2012, accessed October 3, 2012, at http://thediplomat.com/2012/05/21/chinas-small-stick-diplomacy/)

⁶⁶ United States Senate, Committee on Foreign Relations, Committee on Foreign Relations, Hearing on Maritime Disputes and Sovereignty Issues in East Asia, July 15, 2009, Testimony of Peter Dutton, Associate Professor, China Maritime Studies Institute, U.S. Naval War College, pp. 2 and 6-7

⁶⁷ AGI was a U.S. Navy classification for the Soviet vessels in question in which the A meant auxiliary ship, the G meant miscellaneous purpose, and the I meant that the miscellaneous purpose was intelligence gathering. One observer states:

in exercising its navigational and overflight rights as long as other states did likewise. He further proclaimed that all nations will continue to enjoy the high seas rights and freedoms that are not resource related, including the freedoms of navigation and overflight, in the Exclusive Economic Zone he established for the United States consistent with the 1982 Convention. ⁶⁸

DOD states that

the PLA Navy has begun to conduct military activities within the Exclusive Economic Zones (EEZs) of other nations, without the permission of those coastal states. Of note, the United States has observed over the past year several instances of Chinese naval activities in the EEZ around Guam and Hawaii. One of those instances was during the execution of the annual Rim of the Pacific (RIMPAC) exercise in July/August 2012. While the United States considers the PLA Navy activities in its EEZ to be lawful, the activity undercuts China's decades-old position that similar foreign military activities in China's EEZ are unlawful.⁶⁹

In connection with the above DOD statement, a June 2, 2013, blog post stated:

For years, China has criticized the surveillance activities of U.S. naval vessels in its 200 nautical mile exclusive economic zone. Now China has begun, in however small a way, to do the same thing off Guam and Hawaii. And, somewhat counter-intuitively, this may prove to be in the interests of peace, stability and security right across Indo-Pacific Asia.

The revelation came on June 1, at the maritime security session of the Shangri-La Dialogue, Asia's leading informal defense gathering.

It is common knowledge that China has long resented and pushed back against the presence of American surveillance ships and aircraft off its coast. China considers this bad for its national interest – after all, the Americans are presumably collecting data on Chinese military activities, among other things. China also presumably sees the ongoing presence as an insult to its national pride, a reminder of a history of humiliation by foreign powers.

Thus it was striking to hear a Chinese military officer reveal in an open discussion at this conference on Saturday that China had "thought of reciprocating" by "sending ships and planes to the US EEZ". He then went further and announced that China had in fact done so "a few times", although not on a daily basis (unlike the U.S. presence off China).

⁶⁸ Navy Office of Legislative Affairs e-mail to CRS dated September 4, 2012. Similarly, some observers have argued that China's position regarding the SCS and ECS is similar to the U.S. Monroe Doctrine for Latin America in the 19th and early-20th centuries. In response to this argument, one observer states that

^{...} China's policy in the near seas today bears scant resemblance to U.S. policy in the Caribbean and Gulf in the age of the Monroe Doctrine. For one thing, Washington never asserted title to the Caribbean the way Beijing claims the South China Sea. For another, America never sought to restrict naval activities in its near seas, whereas China opposes such things as routine aircraft carrier operations in the Yellow Sea.... In effect, China has vaulted past the most bellicose, most meddlesome interpretations of the Monroe Doctrine and Roosevelt Corollary.

⁽James Holmes, "China's Monroe Doctrine," *The Diplomat* (http://thediplomat.com), June 22, 2012, accessed November 21, 2012, at http://thediplomat.com/2012/06/22/chinas-monroe-doctrine/

⁶⁹ Department of Defense, Annual Report to Congress [on] Military and Security Developments Involving the People's Republic of China 2013, p. 39.

This is big news, as it is the first time China has confirmed what the Pentagon claimed last month in a low-key way in its annual report on Chinese military power. 70

A June 2, 2013, press report stated:

Admiral Samuel Locklear, commander of US forces in the Pacific, on Sunday [June 2] confirmed the revelation from a Chinese military delegate at the Shangri-La Dialogue, a high-level defence forum in Singapore, that the People's Liberation Army navy had started "reciprocating" the US navy's habit of sending ships and aircraft into the 200-nautical-mile zone off China's coast....

"They are, and we encourage their ability to do that," said Adm Locklear about China's claim that its military was making forays into the US EEZ. He added that, as the exclusive economic zones of all coastal states account for about one-third of the world's oceans, attempts to hinder or block free passage through them would cripple military operations....

Military experts said the PLA's new move could either signal a more relaxed attitude on Beijing's part towards Washington's military activities on its doorstep or spell additional friction in other parts of the Pacific....

Chinese sources said the foray into the US EEZ was no more than an experiment so far. "We are considering this as a practice, and we have tried it out, but we clearly don't have the capacity to do this all the time like the US does here," said one Chinese military source who declined to be named because he was not authorised to speak to the media.⁷¹

Some observers have speculated that China's acknowledgment that it is sending ships into U.S. EEZ waters might signal a potential future change in China's position on the EEZ issue. 72 Other observers are skeptical that these deployments signal that such a change might be in the offing.⁷³

Another observer states that "After a rash of incidents are sea in which Chinese military and civilian vessels harassed and interfered with the operations of US naval ships. China now seems to be adopting a maritime and distant water perspective itself - in particular, it is beginning to accept the right of states to conduct observation and intelligence operations in the Exclusive Economic Zone - just as the United States and Russia have done since the beginning of the Cold War." ("China Begins to Embrace UNCLOS," Ocean Law Daily, June 3, 2013.)

Another observer states: "

We shouldn't assume China will be compelled to change course out of fear of a double standard. After all, the whole time Beijing has protested the U.S. presence in its zone, it has been conducting its own surveillance activities in Japan's zone. Those hoping for a new, enlightened Chinese interpretation of the U.N. Convention on the Law of the Sea may be (continued...)

⁷⁰ Rory Metcalf, "Maritime Game-Changer Revealed at Shangri-La Dialogue," *The Diplomat (http://thediplomat.com)*, June 2, 2013.

⁷¹ Kathrin Hille, "Chinese Navy Begins US Economic Zone Patrols," *Financial Times*, June 2, 2013.

⁷² One observer, for example, states that "it amounts to a sign of a Chinese realization that its interpretation of the UN Convention of the Law of the Sea is not in its long-term interests.... As China's economic and strategic interests, and naval capabilities, extend ever further from its shores, it seems that some within the Chinese security establishment are anticipating future benefit from their own country having the legal right to gather intelligence in other countries' EEZs." (Rory Metcalf, "Maritime Game-Changer Revealed at Shangri-La Dialogue," The Diplomat (http://thediplomat.com), June 2, 2013.)

⁷³ One observer, for example, states: "If Beijing is deploying units off Hawaii and Guam, it must be tacitly granting the legitimacy of U.S. and allied operations in China's EEZ, Right? Don't bet on it.... To all appearances a kind of doublethink is at work here.... Despite the plain meaning of the UN Convention on the Law of the Sea (UNCLOS) text, Chinese officials appear entirely comfortable both with the idea that the law of the sea is sacrosanct, and that China can carve out a zone of exception for itself along its historic periphery at smaller neighbors' expense." (James R. Holmes, "China's Doublethink on the Law of the Sea," The Diplomat (http://thediplomat.com), June 5, 2013.

Broader Regional Context

Maritime territorial and EEZ disputes involving China occur in a broader regional context formed by several other elements, including but not limited to the following:

- the growing economic importance of the Asia-Pacific region in general:⁷⁴
- the growing size and importance of China's economy in particular;⁷⁵
- the growing economies of Southeast Asian countries, and the development of regional multilateral bodies such as ASEAN;⁷⁶
- potential new trade agreements with Asia-Pacific countries, such as the Trans-Pacific Partnership (TPP):⁷⁷
- China's military modernization effort;⁷⁸
- an announced U.S. strategic "rebalancing" toward the Asia-Pacific region that includes military, diplomatic, and economic initiatives;⁷⁹
- significant issues other than maritime territorial and EEZ disputes that influence U.S. relations with China, 80 including U.S. relations with and arms sales to Taiwan:81
- concerns over North Korea's nuclear weapon and other military programs: 82 and

(...continued)

disappointed: Recent discussions with Chinese officials suggest that if anything, their enthusiasm for the treaty is receding. (Jeff M. Smith, "China Draws a Line in the Ocean," Washington Times, June 13, 2013.)

⁷⁴ For further discussion, see CRS Report R41969, Rising Economic Powers and the Global Economy: Trends and Issues for Congress, by Raymond J. Ahearn.

⁷⁵ For further discussion, see CRS Report RL33534, China's Economic Rise: History, Trends, Challenges, and Implications for the United States, by Wayne M. Morrison

⁷⁶ For further discussion, see CRS Report R40933, United States Relations with the Association of Southeast Asian Nations (ASEAN), coordinated by Thomas Lum; and CRS Report R40583, U.S. Accession to the Association of Southeast Asian Nations' Treaty of Amity and Cooperation (TAC), by Mark E. Manyin, Michael John Garcia, and Wavne M. Morrison.

⁷⁷ For further discussion, see CRS Report R42694, The Trans-Pacific Partnership Negotiations and Issues for Congress, coordinated by Ian F. Fergusson.

⁷⁸ For further discussion, see CRS Report RL33153, China Naval Modernization: Implications for U.S. Navy Capabilities—Background and Issues for Congress, by Ronald O'Rourke.

⁷⁹ For further discussion, see CRS Report R42448, *Pivot to the Pacific? The Obama Administration's "Rebalancing"* Toward Asia, coordinated by Mark E. Manyin. See also CRS Report R42146, In Brief: Assessing DOD's New Strategic Guidance, by Catherine Dale and Pat Towell; and CRS Report RS22570, Guam: U.S. Defense Deployments, by Shirley A. Kan.

⁸⁰ For further discussion, see, for example, CRS Report R41108, U.S.-China Relations: An Overview of Policy Issues, by Susan V. Lawrence; CRS Report RL33536, China-U.S. Trade Issues, by Wayne M. Morrison; CRS Report RL32496, U.S.-China Military Contacts: Issues for Congress, by Shirley A. Kan; and CRS Report RL34729, Human Rights in China and U.S. Policy, by Thomas Lum.

⁸¹ For further discussion, see CRS Report R41952, U.S.-Taiwan Relationship: Overview of Policy Issues, by Shirley A. Kan and Wayne M. Morrison; and CRS Report RL30957, Taiwan: Major U.S. Arms Sales Since 1990, by Shirley A.

⁸² For further discussion, see CRS Report R41259, North Korea: U.S. Relations, Nuclear Diplomacy, and Internal Situation, by Emma Chanlett-Avery and Ian E. Rinehart, and CRS Report RL34256, North Korea's Nuclear Weapons: Technical Issues, by Mary Beth D. Nikitin.

• political, economic, and security issues other than territorial and EEZ disputes that influence U.S. relations with other countries in the region, including Japan, South Korea, the Philippines, Vietnam, Singapore, and Australia.⁸³

Issues for Congress

Maritime territorial and EEZ disputes in the SCS and ECS raise several potential policy and oversight issues for Congress, including those discussed below.

Risk of United States Being Drawn Into a Crisis or Conflict

One potential issue for Congress concerns the risk that the United States might be drawn into a crisis or conflict over a territorial dispute involving China, particularly since the United States has bilateral defense treaties with Japan and the Philippines. U.S. officials, concerned about the risk that a misunderstanding or miscalculation might cause a dispute over island territories to escalate into a conflict, have urged parties involved in the disputes to exercise restraint and avoid taking provocative actions.⁸⁴ A March 22, 2012, press report stated:

QUESTION: You know, and the question and your comments on the territorial disputes and bringing this up with China.

As—as you—I know the United States urges a peaceful resolution in Egypt (inaudible) size, [sic: East China Sea?] but as you know, the U.S. does have mutual defense (inaudible) with Japan and the Philippines in particular.

Are you increasingly concerned that the United States could get dragged into some kind of military or security conflict given the events of recent months in the Southside (inaudible) [sic: South China Sea?]?

SECRETARY. PANETTA: Well, you know, I—I—I am concerned that—that—that, you know, when these—these countries engage in provocations of one kind or another over these various islands that it raises the possibility that a misjudgment on—on one side or the other could result in—in violence and could result in conflict and that conflict would then, you know, have the potential of expanding.

So it's for that reason that both Secretary Clinton and myself will strongly urge that—that these countries, rather than engaging in that kind of provocative behavior, engage in an effort to find ways to peacefully resolve these kinds of issues.

And we're going to, you know, we're going to face more of this, countries are searching for resources, there's going to be questions raised as to who has jurisdiction over these areas. There has got to be a peaceful way to resolve these issues.

And to the credit of the Asian nations, they developed a code of conduct to try to provide a format for that. I will—I will strongly urge the Chinese and others to participate in an effort to not only adhere to that code, but find a way to be able to enforce it effectively.

(Transcript of press briefing, available online at http://www.defense.gov/transcripts/transcript.aspx? transcriptid=5113. See also Wendell Minnick, "As Bickering Continues Over Disputed Islands, Experts Plot 5 Likely Scenarios," *Defense News*, September 24, 2012: 32.)

⁸³ For further discussion, see, for example, CRS Report RL33436, *Japan-U.S. Relations: Issues for Congress*, coordinated by Emma Chanlett-Avery; CRS Report R41481, *U.S.-South Korea Relations*, coordinated by Mark E. Manyin; CRS Report RL33233, *The Republic of the Philippines and U.S. Interests*, by Thomas Lum; CRS Report R40208, *U.S.-Vietnam Relations in 2013: Current Issues and Implications for U.S. Policy*, by Mark E. Manyin; CRS Report RS20490, *Singapore: Background and U.S. Relations*, by Emma Chanlett-Avery; and CRS Report RL33010, *Australia: Background and U.S. Relations*, by Bruce Vaughn.

⁸⁴ For example, on September 15, 2012, while en route to Tokyo, Secretary of Defense Leon Panetta held a press briefing during which the following exchange occurred:

"Since there are no conventional arms-control regimes, or pre-established frameworks designed to manage escalation, the real possibility exists for conflict within the maritime domain that is not at the time, the place, or for the duration for our choosing," said retired Adm. Patrick Walsh, who left his job as Pacific Fleet commander two months ago.

"The absence of a regime or framework to de-tension the area also creates equal probability for conflict that is regional in context, extending beyond the borders of the Taiwan Strait involving U.S. treaty allies, regional partners as well as multinational commercial interests."

A September 17, 2012, press report stated:

Although the Obama administration has been eager to bolster security cooperation with Manila, U.S. officials do not want to be forced to become militarily involved in obscure territorial feuds.

"I'm pretty frank with people: I don't think that we'd allow the U.S. to get dragged into a conflict over fish or over a rock," said a senior U.S. military official, speaking on the condition of anonymity to discuss deliberations within the Obama administration. "Having allies that we have defense treaties with, not allowing them to drag us into a situation over a rock dispute, is something I think we're pretty all well aligned on."

U.S.-Japan Treaty on Mutual Cooperation and Security

The 1960 U.S-Japan treaty on mutual cooperation and security⁸⁷ states in Article V that

Each Party recognizes that an armed attack against either Party in the territories under the administration of Japan would be dangerous to its own peace and safety and declares that it would act to meet the common danger in accordance with its constitutional provisions and processes.

The United States has reaffirmed on a number of occasions over the years that since the Senkaku Islands are under the administration of Japan, they are included in the territories referred to in Article V of the treaty. (At the same time, the United States, noting the difference between administration and sovereignty, has noted that such affirmations do not prejudice the U.S. approach of taking no position regarding the outcome of the dispute between China, Taiwan, and Japan regarding who has sovereignty over the islands.)⁸⁸ Some observers, while acknowledging

Minister Onodera and I also discussed ongoing friction in the East China Sea, another key regional security challenge that must be resolved peacefully and cooperatively between the parties involved. In our discussion today, I reiterated the principles that govern longstanding U.S. policy on the Senkaku Islands. The United States does not take a position on the ultimate sovereignty of the islands, but we do recognize they are under the administration of Japan and fall under our security treaty obligations.

Any actions that could raise tensions or lead to miscalculations affect the stability of the entire (continued...)

⁸⁵ Bill Gertz, "Beijing's Dangerous Game," *Washington Free Beacon* (http://freebeacon.com), March 22, 2012, accessed October 3, 2012, at http://freebeacon.com/beijings-dangerous-game/.

⁸⁶ Craig Whitlock, "Panetta To Urge China, Japan To Ease Tensions," Washington Post, September 17, 2012: 6.

⁸⁷ Treaty of mutual cooperation and security, signed January 19, 1960, entered into force June 23, 1960, 11 UST 1632; TIAS 4509; 373 UNTS.

⁸⁸ In remarks with the Japanese Defense Minister on April 29, 2013, for example, Secretary of Defense Chuck Hagel stated:

U.S. affirmations that the Senkaku Islands are covered under Article V, have raised questions regarding the scope of potential U.S. actions under Article V. One observer, for example, states:

Despite the US rhetoric that the alliance applies to "all areas under the Japanese administration," Japan sees a loophole in the US position. Because Japan has been asked by the United States to shoulder "primary responsibility" for its territorial defense, a growing number of Japanese believe that the US commitment to retaking the Senkakus if Japan loses administrative control to an invasion by China would be unavailable....

The US stance on the Senkakus can simply but specifically be phrased against any attempt by military means to alter the status quo of Japanese administration of the Senkakus...

US policy on the Senkaku dispute is perceived as ambiguous by its primary ally, Japan. This perceived ambiguity needs to be clarified to keep the US-Japan alliance solid.⁸⁹

Another observer states:

When they convene next month [in December 2012], it behooves Japanese and U.S. leaders to take a frank, Thucydidean look at their security pact. Like classical Athens, America could find itself dragged into conflict or war against a peer competitor if it commits itself too firmly to a smaller ally for secondary—to Washington—objectives. The law of unintended consequences applies. Or, like Corcyra, Japan maybe better off building up its own naval might, and thus its capacity to act independently, rather than entrusting its interests to a strong yet ambivalent patron.

Washington would doubtless honor its promise to defend the Senkaku Islands, for instance. But it would fight less to perpetuate Japanese control of some flyspecks on the map than to preserve an alliance that anchors the U.S. forward presence in Asia. That's a significant difference, implying different priorities and serious prospects for discord in stressful times. Discerning, candidly acknowledging, and working around such disparities will serve the allies well. Let's take the long view of alliance politics. 90

(...continued)

region. Therefore, the United States opposes any unilateral or coercive action that seeks to undermine Japan's administrative control, a message General [Martin] Dempsey [the Chairman of the Joint Chiefs of Staff] conveyed to his counterparts last week in Beijing.

(U.S. Department of State, Press Conference with Secretary Hagel and Defense Minister Onodera from the Pentagon, April 29, 2013, accessed May 16, 2013, at http://www.defense.gov/transcripts/transcript.aspx?transcriptid=5230.)

Similarly, in remarks with the Japanese Foreign Minister on January 18, 2013, Secretary of State Hillary Clinton stated:

With regard to regional security, I reiterated longstanding American policy on the Senkaku Islands and our treaty obligations. As I've said many times before, although the United States does not take a position on the ultimate sovereignty of the islands, we acknowledge they are under the administration of Japan and we oppose any unilateral actions that would seek to undermine Japanese administration and we urge all parties to take steps to prevent incidents and manage disagreements through peaceful means.

(U.S. Department of State, Remarks With Japanese Foreign Minister Fumio Kishida After Their Meeting, January 18, 2013, accessed March 25, 2013, at http://www.state.gov/secretary/rm/2013/01/203050.htm.)

⁸⁹ Yoichiro Sato, "The Senkaku Dispute and the US-Japan Security Treaty," PacNet #57 (Pacific Forum CSIS, Honolulu, Hawaii), September 10, 2012, accessed online October 2, 2012, at http://csis.org/files/publication/Pac1257.pdf.

⁹⁰ James R. Holmes, "Thucydides, Japan and America," *The Diplomat* (http://thediplomat.com/the-naval-diplomat), November 27, 2012.

A November 11, 2012, press report states:

Japan and the United States have agreed to discuss updating 15-year-old guidelines on their security alliance in view of China's growing military presence in the region, a Japanese official said....

The agreement comes at a time when state-operated Chinese ships have been spotted loitering in waters near Japan-controlled islands at the center of a dispute with China and Taiwan, stoking fears of a maritime clash.⁹¹

A February 16, 2013, press report states:

The highest-ranking U.S. military commander in Japan expressed concern about Tokyo's intensifying territorial dispute with China, calling it "a very bad situation," and blamed the Chinese navy for what he termed "a provocative act that can become dangerous."

Lt. Gen. Sam Angelella, commander of U.S. Forces Japan, also made a point of praising the Japanese military's handling of a string of recent incidents with the Chinese military, going further than previous top American officials, who had issued more even-handed statements urging restraint from both sides.

The Japanese Self-Defense Forces showed "very professional reactions" in the latest standoffs—a subject of harsh disagreement between Tokyo and Beijing in their contention over small uninhabited islands in the East China Sea, Lt. Gen. Angelella said in his first one-on-one media interview since assuming last summer the post as the head of 50,000 U.S. military personnel based in Japan.

"We are very proud of the reactions," he said. "That's a result of the close training we've had together." The Japanese response, he added, was "not provocative, not returning radar locks and such." "92

A March 20, 2013, press report states:

U.S. and Japan are updating plans to defend East China Sea islands claimed by both Tokyo and Beijing, according to a defense official.

But the official emphasized that the updated plans are routine, and do not signal a change in the U.S. stance urging a peaceful resolution to the dispute. 93

An April 15, 2013, press report stated:

America's strategic rebalancing toward the Pacific—known as the "Asia pivot"—could meet its first unwanted test over the Japanese-controlled Senkaku Islands, now being challenged for control by China....

-

⁹¹ Shigemi Sato, "Japan, U.S. To Discuss Revising Defense Guidelines," *DefenseNews.com* (*Agence France-Presse*), November 11, 2012. See also Martin Fackler, "Japan Seeks Tighter Pact With U.S. To Confront China," *NYTimes.com*, November 9, 2012; "Japan, U.S. To Review Defense Guidelines," *Japan Times*, November 11, 2012; "Defense Official To Visit U.S. To Discuss Alliance," *Kyodo News*, November 8, 2012.

⁹² Yuka Hayashi, "U.S. Commander Chides China Over 'Provocative Act," Wall Street Journal, February 16, 2013: 7.

⁹³ Julian E. Barnes, "U.S., Japan Update Plans To Defend Islands," *New York Times*, March 20, 2013. See also Kiyoshi Takenaka, "China "Extremely Concerned" About U.S.-Japan Island Talk, *Reuters* (http://in.reuters.com), March 21, 2013.

The question many are asking is: Would Washington fulfill its defense treaty obligations with Japan by taking an active military role to remove Chinese forces from the islands? Or would the U.S. hesitate for political and economic reasons to placate China? If so, what would this mean for regional confidence in America's commitments to peace and stability?

This could be America's "Suez moment," said Paul Giarra, who heads Global Strategies & Transformation, a national defense and strategic planning consulting firm in Washington. It could be the moment when America, hobbled by massive debt, domestic political spasms and the lingering wounds of two exhaustive wars, finally realizes, as did Great Britain during the Suez crisis of 1956, that its ability to fulfill its international strategic commitment in a complex, multipolar world ends.

And if the U.S. fails to uphold its treaty obligations to Japan in such a scenario, could this force Japan, South Korea, Taiwan and the Philippines to question whether it is in their best interests to cater to a declining superpower that is no longer able to meet the minimum requirements of its pledges during a crisis? Or will the U.S., guided by the lights of a bygone era of being the unilateral superhero, dive into a war with an economic superpower that does not share America's cost-benefit morality or its reciprocal military restraint?...

If the U.S. did not back up Japan's claims with military assistance, the Japanese would be "very disappointed," and "political pressure for the revision of [Japan's pacifist] Constitution would certainly increase," Nakai said.

Masashi Nishihara, president of Japan's Research Institute for Peace and Security, said, "U.S. failure to assist Japan on the Senkakus" would be a "serious blow to the alliance."

For the U.S. to stay out of the conflict would require "some legal gymnastics to explain away repeated assurances that the treaty covers the Senkakus," said Toshi Yoshihara, a professor at the U.S. Naval War College.

Part of the problem in securing U.S. military assistance is the vast range of Chinese invasion scenarios. Nishihara said it could simply be a fleet of Chinese fishing boats that have militia disguised as fishermen who land "en masse" on the disputed islands.

"Because it will not be an armed attack, the security treaty will not be invoked, and the U.S. may not be involved," he said. 94

A June 19, 2013, press report states:

President Obama told Chinese President Xi Jinping that the United States would back Japan in any armed conflict over the Senkaku islands that are the subject of a major Chinese-Japanese dispute.

A U.S. official said the president's comments were intended to avoid a military miscalculation by Beijing, which in recent weeks has ratcheted up tensions with military incursions near the uninhabited islands that the Chinese call Diaoyu. 95

A June 21, 2013, blog post states:

-

⁹⁴ Wendell, Minnick, "Senkakus Could Be Undoing of Asia Pivot," Defense News, April 15, 2013: 16.

⁹⁵ Item entitled "U.S. Warns China" in Bill Gertz, "Inside the Ring: NSA Contractor Threat," *Washington Times*, June 19, 2013.

Inexperienced Chinese naval officers ran the risk of sparking a confrontation with Japan in the East China Sea, a leading Japanese military academic has warned.

Speaking at the Griffith Asia Institute in Brisbane, Australia, Lt. Gen. Noboru Yamaguchi of Japan's National Defense Academy said China's rapid build-up could see it match the United States in military expenditure by 2030, but the greater danger was an "accident" provoking an incident.

"Equipment can be expanded very rapidly, but navy captains take 20 years to train – and if that's not the case, then many young captains and untrained sailors piloting ships and submarines may cause quite a dangerous situation," he said in his June 13 speech. 96

U.S.-Philippines Mutual Defense Treaty97

The 1951 U.S.-Philippines mutual defense treaty⁹⁸ states in Article IV that

Each Party recognizes that an armed attack in the Pacific Area on either of the Parties would be dangerous to its own peace and safety and declares that it would act to meet the common dangers in accordance with its constitutional processes.

Article V states that

For the purpose of Article IV, an armed attack on either of the Parties is deemed to include an armed attack on the metropolitan territory of either of the Parties, or on the island territories under its jurisdiction in the Pacific or on its armed forces, public vessels or aircraft in the Pacific.

The United States has reaffirmed on a number of occasions over the years its obligations under the U.S.-Philippines mutual defense treaty. On May 9, 2012, Filipino Foreign Affairs Secretary Albert F. del Rosario issued a statement providing the Philippine perspective regarding the treaty's application to territorial disputes in the SCS. The following day, at a State Department press briefing, the following exchange occurred:

As stated in the MDT's [Mutual Defense Treaty's] preamble, both the Philippines and the U.S. desire to publicly declare, through the MDT, their sense of unity and common determination to defend themselves against external armed attack, so that no potential aggressor could be under the illusion that either of them stands alone in the Pacific Area. (refer to the 3rd paragraph of the MDT's preamble.)...

On January 6, 1979, U.S. Secretary of State Cyrus Vance in his letter to Philippine Foreign Secretary Carlos P. Romulo, cited Article V of the MDT and stated that "... as provided in Article V, an attack on Philippine armed forces, public vessels or aircraft in the Pacific would not have to (continued...)

⁹⁶ Anthony Fensom, "Yamaguchi: China Military Build-Up Risks Accident," *The Diplomat (http://thediplomat.com)*, June 21, 2013.

⁹⁷ For additional discussion of U.S. obligations under the U.S.-Philippines mutual defense treaty, see CRS Report RL33233, *The Republic of the Philippines and U.S. Interests*, by Thomas Lum.

⁹⁸ Mutual defense treaty, signed August 30, 1951, entered into force August 27, 1952, 3 UST 3947, TIAS 2529, 177 UNTS 133.

⁹⁹ See, for example, the Joint Statement of the United States-Philippines Ministerial Dialogue of April 30, 2012, available online at http://www.state.gov/r/pa/prs/ps/2012/04/188977.htm, which states in part that "The United States and the Republic of the Philippines reaffirm our shared obligations under the Mutual Defense Treaty, which remains the foundation of the U.S.-Philippines security relationship."

¹⁰⁰ The statement stated in part (underlining as in the original):

QUESTION: The Philippines said yesterday that Secretary Clinton and Secretary Panetta has pledged to honor the 1951 Mutual Defense Treaty, if Philippines were under attack in South China Sea, the U.S. will—would protect them from attack. Is this the case?

MS. [VICTORIA] NULAND [STATE DEPARTMENT SPOKESPERSON]: Well, first, with regard to the South China Sea in general and the ongoing dispute over this issue, as the Secretary has said many times—we'll say it again—we urge that diplomatic efforts be used to resolve the current situation. We support any kind of collaborative, diplomatic process by the claimants to resolve the disputes without any kind of coercion, and in that regard, we urge restraint and we discourage any kind of escalation of tensions. We opposed the threat or use of force in any way.

That said, in the context of the visit here, as we always do when we meet with Philippine leaders, we reconfirmed our commitment to the Mutual Defense Treaty.

QUESTION: So if the U.S.—

MS. NULAND: I'm not going to get into any hypotheticals. That was a very good effort though. 101

At a September 20, 2012, hearing before the East Asian and Pacific Affairs subcommittee of the Senate Foreign Relations Committee, Senator Richard Lugar asked Kurt Campbell, the Assistant Secretary of State, Bureau of East Asian and Pacific Affairs, "... is there a common understanding

(...continued)

occur within the metropolitan territory of the Philippines or island territories under its jurisdiction in the Pacific in order to come within the definition of Pacific area in Article V."....

On May 24, 1999, US Ambassador to the Philippines Thomas C. Hubbard wrote a letter to Foreign Secretary Domingo L. Siazon affirming that "the US Government stands by its statements in the Vance-Romulo letter of January 6, 1979." Moreover, in the same letter, Amb. Hubbard cited Defense Secretary William Cohen's statement that "the US considers the South China Sea to be part of the Pacific Area."....

It is important to note that, even in the absence of an actual armed attack against either the Philippines and the U.S., Article III of the MDT provides that the Philippines and the US, "through their Foreign Ministers or their deputies, will consult together from time to time regarding the implementation of this Treaty and whenever in the opinion of either of them the territorial integrity, political independence or security of either of the Parties is threatened by external armed attack in the Pacific."

(Statement of Secretary del Rosario regarding the Philippines-U.S. Mutual Defense Treaty, May 9, 2012, accessed September 20, 2012, at http://www.gov.ph/2012/05/09/statement-of-secretary-del-rosario-regarding-the-philippines-u-s-mutual-defense-treaty-may-9-2012/.)

¹⁰¹ Transcript of press briefing, available online at http://www.state.gov/r/pa/prs/dpb/2012/05/189645.htm. Similarly, in remarks to the press by Secretary of State Hillary Clinton and Philippines Foreign Secretary Albert del Rosario on June 23, 2011, the following exchange occurred:

QUESTION: Good afternoon, Madam Secretary, Secretary del Rosario. From ABS-CBN [a media organization in the Philippines]. The Spratly issue is what preoccupies many Filipinos right now as far as foreign affairs is concerned. And one question that keeps cropping up is: What will America do if China attacks Filipino forces in the Spratly Islands?...

SECRETARY CLINTON: Well, as to your first question, the United States honors our Mutual Defense Treaty and our strategic alliance with the Philippines. I'm not going to discuss hypothetical events, but I want to underscore our commitment to the defense of the Philippines....

Transcript of Remarks With Philippines Foreign Secretary Albert del Rosario After Their Meeting, June 23, 2011, available online at http://www.state.gov/secretary/rm/2011/06/166868.htm.

Congressional Research Service

now of United States obligations under the United States-Philippine Mutual Defense Treaty in Manila and in Washington. And how do these understandings relate to the South China Sea? And are we (inaudible) on this, both in our dialogue with the Philippines as well as with ourselves?" Campbell replied in part that

there is a critical defense component to it [the U.S.-Philippines relationship] as well that you articulated that you have seen that we are working on in terms of our strategic dialogues. And I think more will be clear as we go forward in the months and years to come....

Now, we stand by and fully honor or MDT commitments....

We have a much more effective set of cooperation on maritime domain awareness. We are shifting some of our military collaboration, which in the past has been primarily involved in critical issues in Mindanao. And we're focused more now on issues associated with naval coordination cooperation.

We've just recently inaugurated the National Coast Watch System. And we're looking to articulate a number of new areas for diplomacy going forward. And I would say that behind the scenes our diplomacy with the Philippines in the last several months have been—has been extraordinarily intense, and we will continue with that process going forward. ¹⁰²

On April 2, 2013, Secretary of State John Kerry stated:

The Philippines is one of our five Asia-Pacific allies, and a very, very important relationship at this point in time when there are tensions over the South China Sea, where we support a code of conduct, and we are deeply concerned some of those tensions and would like to see it worked out through a process of arbitration. ¹⁰³

One observer states:

The United States could be drawn into a China-Philippines conflict because of its 1951 Mutual Defense Treaty with the Philippines.... American officials insist that Washington does not take sides in the territorial dispute in the South China Sea and refuse to comment on how the United States might respond to Chinese aggression in contested waters. Nevertheless, an apparent gap exists between American views of U.S. obligations and Manila's expectations. In mid-June 2011, a Filipino presidential spokesperson stated that in the event of armed conflict with China, Manila expected the United States would come to its aid. Statements by senior U.S. officials may have inadvertently led Manila to conclude that the United States would provide military assistance if China attacked Filipino forces in the disputed Spratly Islands.

With improving political and military ties between Manila and Washington, including a pending agreement to expand U.S. access to Filipino ports and airfields to refuel and service its warships and planes, the United States would have a great deal at stake in a China-Philippines contingency. Failure to respond would not only set back U.S. relations with the Philippines but would also potentially undermine U.S. credibility in the region with its allies and partners more broadly. A U.S. decision to dispatch naval ships to the area, however, would risk a U.S.-China naval confrontation....

¹⁰² Transcript of hearing.

Remarks With Philippine Foreign Secretary Albert Del Rosario Before Their Meeting, Washington, DC, April 2, 2013, accessed April 9, 2013, at http://www.state.gov/secretary/remarks/2013/04/206821.htm.

... Washington should clarify in its respective dialogues with Manila and Hanoi the extent of the United States' obligations and commitments as well as the limits of likely U.S. involvement in future disputes. Clarity is necessary both to avoid a scenario in which regional actors are emboldened to aggressively confront China and to avert a setback to U.S. relations with regional nations due to perceptions of unfulfilled expectations. ¹⁰⁴

Potential Oversight Questions for Congress

Potential oversight questions for Congress include the following:

- How much risk is there of the United States being drawn into a crisis or conflict over maritime territorial disputes involving China in the SCS and ECS, particularly those involving Japan and the Philippines, with whom the United States has bilateral defense treaties?
- Have U.S. officials taken appropriate and sufficient steps to help reduce the risk of maritime territorial disputes in the SCS and ECS escalating into conflicts?
- Do the United States and Japan have a common understanding of potential U.S. actions under Article IV of the U.S.-Japan Treaty on Mutual Cooperation and Security in the event of a crisis or conflict over the Senkaku Islands? What steps has the United States taken to ensure that the two countries share a common understanding?
- Do the United States and the Philippines have a common understanding of how the 1951 U.S.-Philippines mutual defense treaty applies to maritime territories in the SCS that are claimed by both China and the Philippines, and of potential U.S. actions under Article IV of the treaty in the event of a crisis or conflict over the territories? What steps has the United States taken to ensure that the two countries share a common understanding?
- Aside from public statements, what has the United States communicated to China regarding potential U.S. actions under the two treaties in connection with maritime territorial disputes in the SCS and ECS?
- Has the United States correctly balanced ambiguity and explicitness in its communications to various parties regarding potential U.S. actions under the two defense treaties?
- How do the two treaties affect the behavior of Japan, the Philippines, and China in managing their territorial disputes? To what extent, for example, would they help Japan or the Philippines resist potential Chinese attempts to resolve the disputes through intimidation, or, alternatively, encourage risk-taking or brinksmanship behavior by Japan or the Philippines in their dealings with China on the disputes? To what extent do they deter or limit Chinese assertiveness or aggressiveness in their dealings with Japan the Philippines on the disputes?

¹⁰⁴ Bonnie S. Glaser, *Armed Clash in the South China Sea*, Council on Foreign Relations, Center for Preventive Action, April 2012, pp. 2, 8.

¹⁰⁵ A December 16, 2012, press report states that "Manila has been warned by experts and former U.S. officials visiting the region—most recently former Pentagon number three official Michele Flournoy last month in Australia—not to mistake American engagement in the region as a green light to take steps in the disputed water that provoke China. (Paul Eckert, "Disputes Over Small Islands Poses Big Conundrum for U.S.," *Reuters*, December 16, 2012.)

• Has the DOD adequately incorporated into its planning crisis and conflict scenarios arising from maritime territorial disputes in the SCS and ECS that fall under the terms of the two treaties?¹⁰⁶

Risk of U.S.-China Incidents in China's EEZ

Another potential oversight issue for Congress concerns the risk of future incidents between U.S. and Chinese ships and aircraft arising from U.S. military survey and surveillance activities in the EEZ that China unequivocally derives from its mainland coast. As mentioned earlier, the dispute between China and other countries, particularly the United States, over whether China has a right under UNCLOS to regulate the activities of foreign military forces operating within its EEZ appears to be at the heart of multiple incidents between Chinese and U.S. ships and aircraft in China's EEZ in 2001, 2002, and 2009.

Option of Reducing U.S. Survey and Surveillance Activities in China's EEZ

One option for reducing the risk of incidents between U.S. and Chinese ships and aircraft in China's EEZ would be to reduce U.S. military survey and surveillance activities conducted there. Supporters of this option might argue one or more of the following:

- There are alternative ways to collect some of the information collected through these activities.
- Information collected through these activities is not worth the risk they create of a U.S.-Chinese incident at sea that could lead to a larger U.S.-Chinese crisis. ¹⁰⁷
- The 2001 aircraft collision leading to the emergency landing of the damaged U.S. EP-3 electronic surveillance aircraft on China's Hainan island caused a serious incident in U.S.-Chinese relations, and may have led to an intelligence loss because of the opportunity it provided for China to inspect the EP-3 before it was transported back to the United States.

the United States should review its surveillance and reconnaissance activities in the air and waters bordering China's twelve-mile territorial sea and assess the feasibility of reducing their frequency or conducting the operations at a greater distance. Any modification of U.S. close-in surveillance and reconnaissance activities requires assessment of whether those sources are uniquely valuable or other intelligence collection platforms can provide sufficient information about Chinese military developments. The United States should not take such a step unilaterally; it should seek to obtain a concession from Beijing in return lest China interpret the action as evidence of U.S. decline and weakness.

(Bonnie S. Glaser, *Armed Clash in the South China Sea*, Council on Foreign Relations, Center for Preventive Action, April 2012, p. 8.)

Relations Committee, Kurt Campbell, the Assistant Secretary of State, Bureau of East Asian and Pacific Affairs, stated in his prepared remarks: "We have also coordinated closely with our colleagues at the Department of Defense to ensure that our South China Sea diplomacy is supported by an effective and well-calibrated defense strategy." (Testimony [prepared statement] of Kurt Campbell, Assistant Secretary of State Bureau of East Asian and Pacific Affairs, U.S. Department of State, Before the Senate Foreign Relations Committee, Subcommittee on East Asian and Pacific Affairs, September 20, 2012, [on] Maritime Territorial Disputes and Sovereignty Issues in Asia, p. 5. Campbell's prepared statement did not elaborate on how U.S. defense strategy supports U.S. diplomacy toward the South China Sea.)

¹⁰⁸ For a discussion, see, for example, page 28 of CRS Report RL30946, *China-U.S. Aircraft Collision Incident of April* (continued...)

Opponents of this option might argue one or more of the following:

- Although there are alternative ways to collect some of the information, they are less effective or incapable of collecting certain types of information.
- Reducing U.S. military survey and surveillance activities conducted in China's EEZ would reduce U.S. military preparedness for conducting potential combat operations in the region.¹⁰⁹
- Reducing U.S. military survey and surveillance activities conducted in China's EEZ could be viewed as rewarding China for resisting those operations, which could encourage further Chinese resistance, or as acceding to China's position on whether coastal states have a right under UNCLOS to regulate the activities of foreign military forces in their EEZs, which could encourage greater international acceptance of China's position, or as signaling a weakening U.S. security commitment to the region. 110

Option of Entering Into a U.S.-China Incidents-at-Sea (INCSEA) Agreement

Another option for reducing the risk of incidents between U.S. and Chinese ships and aircraft in China's EEZ would be to enter into an agreement with China regulating the behavior of U.S. Chinese ships and aircraft that are operating in proximity with one another. Such an agreement could be broadly similar to the May 1972 U.S.-Soviet agreement on the prevention of incidents on and over the high seas, commonly known as the Incidents-at-Sea (INCSEA) agreement. 111

Supporters of this option could argue one or more of the following:

The U.S. Navy should continue conducting military activities in China's EEZ and in other foreign EEZ's where our military and national security interests require us to conduct those activities. Not only are these activities permissible under international law, but they support military training requirements and assist in building situational awareness of other nations' military and maritime law enforcement activities in order to help determine military intent. Additionally, they serve the purpose of challenging excessive maritime claims that have the potential of undermining freedom of navigation. Failure to operate in areas where we have a legal right to operate would set an adverse precedent that could impact freedom of navigation worldwide. These military activities should be conducted routinely, and without advance notice or consent, in accordance with international law.

(China's Active Defense Strategy and its Regional Impact, Prepared statement by Stacy A. Pedrozo, CAPT, JAGC, USN1, U.S. Navy Military Fellow, Council on Foreign Relations, Before the U.S.-China Economic & Security Review Commission, United States House of Representatives, First Session, 112th Congress, January 27, 2011, pp. 8-9. (The title page mistakenly shows a date of January 27, 2010.)

^{(...}continued)

^{2001:} Assessments and Policy Implications, by Shirley A. Kan et al.

¹⁰⁹ For a discussion of the value of maritime surveillance operations in preparing for potential combat operations, see, for example, pages 29-31 of CRS Report RL30946, China-U.S. Aircraft Collision Incident of April 2001: Assessments and Policy Implications, by Shirley A. Kan et al.

¹¹⁰ One observer, for example, states:

¹¹¹ 23 UST 1168; TIAS 7379; UNTS 151. The agreement was signed at Moscow on May 25, 1972, and entered into force the same day.

- The May 1972 U.S.-Soviet INCSEA agreement is regarded by observers as having been successful in helping to reduce the risk of incidents between U.S. and Soviet ships and aircraft during the Cold War.
- A broadly similar agreement with China could reduce the risk of incidents involving U.S. and Chinese ships and aircraft, and could be useful in that regard as a confidence-building measure.
- The terms of such an agreement could be drafted to be consistent with the U.S. position on whether a coastal state has the right to regulate foreign military forces operating in their EEZs.

Opponents of this option could argue one or more of the following:

- The May 1972 U.S.-Soviet INCSEA agreement reflected the strategic nuclear arms competition then underway between the United States and the Soviet Union, and the consequent desire to take steps to prevent incidents that could escalate to a strategic nuclear war. In contrast, the United States and China are not involved in an equivalent strategic nuclear arms competition. In addition, the May 1972 U.S.-Soviet INCSEA agreement was negotiated at a time when U.S. and Soviet perspectives on freedom of navigation issues were arguably converging. It is less clear, in contrast, that there is an emerging analogous convergence of U.S. and Chinese perspectives on these issues.
- China and the United States are already parties to the October 1972 multilateral convention on the international regulations for preventing collisions at sea (commonly known as the COLREGs or the "rules of the road"),¹¹² as well as the multilateral Code for Unalerted Encounters at Sea (CUES),¹¹³ a voluntary code produced by the Western Pacific Naval Symposium (WPNS),¹¹⁴ and the 1998

The Western Pacific Naval Symposium (WPNS) comprises navies whose countries border the Pacific Ocean region. It was inaugurated in 1988 after navy chiefs attending the International Seapower Symposium in 1987 agreed to establish a forum where leaders of regional navies could meet to discuss cooperative initiatives. Under the WPNS, member countries convene biennially to discuss regional and global maritime issues.

As of October 2010, WPNS membership stands at 20 members and four observers. They are:

Members: Australia, Brunei, Cambodia, Canada, Chile, France, Indonesia, Japan, Malaysia, New Zealand, Papua New Guinea, People's Republic of China, Philippines, Republic of Korea, Russia, Singapore, Thailand, Tonga, United States of America and Vietnam

Observers: Bangladesh, India, Mexico and Peru

(Singapore Ministry of Defense, "Fact Sheet: Background of the Western Pacific Naval Symposium, MCMEX, DIVEX and NMS," updated March 25, 2011, accessed October 1, 2012, at http://www.mindef.gov.sg/imindef/news_and_events/nr/2011/mar/25mar11_nr/25mar11_fs.html. (continued...)

¹¹² 28 UST 3459; TIAS 8587. The treaty was done at London October 20, 1972, and entered into force July 15, 1977. A summary of the agreement is available online at http://www.imo.org/about/conventions/listofconventions/pages/colreg.aspx.

¹¹³ For more on CUES, see Mark E. Redden and Phillip C. Saunders, *Managing Sino-U.S. Air and Naval Interactions: Cold War Lessons and New Avenues of Approach*, Washington, Center for the Study of Chinese Military Affairs, Institute for National Strategic Studies, National Defense University, September 2012, pp. 8-9. The text of the 2003 CUES Review Supplement was accessed October 1, 2012, at http://navy.mil.my/wpns2012/images/stories/dokumen/WPNS%202012%20PRESENTATION%20FOLDER/ACTION%20ITEMS%20WPNS%20WORKSHOP%202012/CUES.PDF.

¹¹⁴ As described in one press release, the WPNS

bilateral U.S.-Chinese Military Maritime Consultative Agreement (MMCA), which is aimed at reducing the chances of confrontation between the two countries' militaries at sea and in the air. Managing U.S.- interactions at sea requires standards to govern conduct and a forum to discuss incidents. A new INCSEA-like agreement is not necessary, because both of these things are already in place: The COLREGs and CUES provide the standards, and the consultative mechanism created by the MMCA creates the forum.

Chinese vessels violated both the COLREGs and Article 94 of UNCLOS in past incidents with U.S. ships. 116 Consequently, signing a new INCSEA-like agreement with China could be viewed as rewarding China for those violations and be of questionable value in preventing future U.S.-Chinese incidents at sea. 117

(...continued)

See also the website for the 2012 WPNS at http://www.navy.mil.my/wpns2012/.)

This assertive and aggressive behavior of the Chinese Navy and other maritime law enforcement agencies has led to recent discussions concerning whether the U.S. needs to enter into some type of INCSEA or INCSEA-like agreement with the Chinese. During a recent interview [published in the Financial Times on January 11, 2011], the Chief of Naval Operations, ADM Gary Roughead, said his view was that such an agreement was unnecessary, even though he acknowledged that the potential for "missteps" was there. "To say that we need something like that almost defines the type of relationship—that you are unable to operate within the norms of the international structure and that you need something apart and I am just not there," he said. I fully concur with the CNO's position and also believe that an INCSEA agreement is a bad idea for several reasons—(1) China and the U.S. are not Cold War adversaries and to enter into such a bilateral agreement would suggest that type of relationship, (2) China and the U.S. have already agreed to procedures as members of the Western Pacific Naval Symposium—these rules, entitled the "Code for Unalerted Encounters at Sea" (CUES) cover situations where all member countries encounter other maritime forces—they provide specific navigational practices and procedures to ensure safety of navigation and mariners, and (3) both China and the U.S. are already parties to the Collision Regulations and must abide by their provisions as a matter of international law. The failure of Chinese flagged vessels to abide by existing agreements does not mean that we should create yet another agreement with a similar content and purpose.

(China's Active Defense Strategy and its Regional Impact, Prepared statement by Stacy A. Pedrozo, CAPT, JAGC, USN1, U.S. Navy Military Fellow, Council on Foreign Relations, Before the U.S.-China Economic & Security Review Commission, United States House of Representatives, First Session, 112th Congress, January 27, 2011, p. 8. (The title page mistakenly shows a date of January 27, 2010.)

Another observer suggests taking steps other than a new INCSEA-like agreement:

Operational safety measures and expanded naval cooperation between the United States and China can help to reduce the risk of an accident between ships and aircraft. The creation of the Military Maritime Consultative Agreement (MMCA) in 1988 was intended to establish "rules of the road" at sea similar to the U.S.-Soviet Incidents at Sea Agreement (INCSEA), but it has not been successful. Communication mechanisms can provide a means to defuse tensions in a crisis and prevent escalation. Political and military hotlines have been set up, though U.S. officials have low confidence that they would be utilized by their Chinese counterparts during a crisis. An additional (continued...)

-

¹¹⁵ For more on the MMCA, see CRS Report RL32496, *U.S.-China Military Contacts: Issues for Congress*, by Shirley A. Kan.

¹¹⁶ For a detailed argument that the behavior of Chinese ships in the March 2009 U.S.-Chinese incident at sea in China's EEZ violated the COLREGs and Article 94 of UNCLOS, see Jonathan G. Odom, "The True 'Lies' of the *Impeccable* Incident: What Really Happened, Who Disregarded International Law, and Why Every Nation (Outside of China) Should Be Concerned," *Michigan State Journal of International Law*, vol. 18, no. 3, 2010: 16-22. Accessed online September 25, 2012, at http://papers.ssrn.com/sol3/papers.cfm?abstract_id=1622943.

¹¹⁷ One observer taking this position states:

Potential Oversight Questions for Congress

Potential oversight questions for Congress include the following:

- What changes, if any, were made to the frequency or nature of U.S. military survey and surveillance operations in China's EEZ following the incidents between Chinese and U.S. ships and aircraft of 2001, 2002, and 2009? What effect have any such changes had on U.S. military preparedness for conducting potential combat operations in the region?
- How well can information collected by U.S. military survey and surveillance operations in China's EEZ be collected through other means?
- What process does the Administration use to balance the desire to avoid U.S.-Chinese incidents in China's EEZ against the preparedness benefits of operating survey and surveillance operations in China's EEZ and the desire to avoid taking actions that could be viewed as rewarding China for resisting those operations or as acceding to China's view on whether coastal states have a right under UNCLOS to regulate the activities of foreign military forces in their EEZs?
- What are the potential advantages and disadvantages for the United States of entering into an INCSEA-like agreement with China? How interested would China be in an INCSEA-like agreement?¹¹⁸
- Is the number of countries that share China's view on whether coastal states have a right under UNCLOS to regulate the activities of foreign military forces in their EEZs growing, and if so, what steps is the Administration taking to stop or reverse this growth? What activities is the Administration taking, vis-a-vis China or other countries, to reinforce the U.S. position on whether coastal states have a right under UNCLOS to regulate the activities of foreign military forces in their EEZs?
- One of the 27 countries listed earlier (see "Dispute Regarding China's Rights Within Its EEZ") as having restrictions inconsistent with UNCLOS that would limit the exercise of high seas freedoms by foreign navies beyond 12 nautical miles from the coast is Portugal. Given Portugal's status as a NATO ally and a historical maritime power, to what extent do Portugal's restrictions make it harder for the United States to defend its position on the question of whether coastal states have the right to regulate foreign military activities in their EEZs? What steps has the Administration taken to encourage Portugal, as a NATO ally

(...continued)

-

hotline to manage maritime emergencies should be established at an operational level, along with a signed political agreement committing both sides to answer the phone in a crisis. Joint naval exercises to enhance the ability of the two sides to cooperate in counter-piracy, humanitarian assistance, and disaster relief operations could increase cooperation and help prevent a U.S.-China conflict.

(Bonnie S. Glaser, *Armed Clash in the South China Sea*, Council on Foreign Relations, Center for Preventive Action, April 2012, pp. 4-5.)

¹¹⁸ For a discussion of various factors bearing on these questions, see Mark E. Redden and Phillip C. Saunders, *Managing Sino-U.S. Air and Naval Interactions: Cold War Lessons and New Avenues of Approach*, Washington, Center for the Study of Chinese Military Affairs, Institute for National Strategic Studies, National Defense University, September 2012, 35 pp.

that derives collective security benefits from U.S. defense efforts, to end its restrictions and affirm the U.S. position on the question of whether coastal states have the right to regulate foreign military activities in their EEZs?

- Another one of the 27 countries listed earlier is Thailand—a country with a coast on the Gulf of Thailand, a body of water that opens onto the South China Sea. Given Thailand's status as the United States' oldest ally in Southeast Asia (as described by DOD) and as the host country for the annual Cobra Gold exercise, the United States' longest-standing military exercise in the Pacific, what steps has the Administration taken to encourage Thailand to end its restrictions that would limit the exercise of high seas freedoms by foreign navies beyond 12 nautical miles from the coast and affirm the U.S. position on the question of whether coastal states have the right to regulate foreign military activities in their EEZs?
- Another one of the 27 listed earlier is Vietnam—a country whose relations with the United States have improved in recent years, in part because of China's activities in the SCS. What steps has the Administration taken to encourage Vietnam to end its restrictions that would limit the exercise of high seas freedoms by foreign navies beyond 12 nautical miles from the coast and affirm the U.S. position on the question of whether coastal states have the right to regulate foreign military activities in their EEZs?
- China in recent years has begun to operate small numbers of navy ships in the Indian Ocean (for anti-piracy operations), the Persian Gulf, and the Mediterranean Sea. Chinese officials are also concerned about the security of their maritime oil supply routes from the Persian Gulf. To what extent have U.S. officials communicated to Chinese officials that, in light of these developments, China arguably has an increasing interest in changing its position on whether coastal states have a right under UNCLOS to regulate the activities of foreign military forces in their EEZs?

In connection with the final question above, one observer states:

Cobra Gold, the United States' longest-standing military exercise in the Pacific, kicks off this weekend, bringing together more than 10,000 members of the U.S. and six other militaries to focus on interoperability and multinational coordination and training....

This year's exercise is the 31st iteration of the annual exercise hosted by Thailand and the United States since 1980....

Experience gained during the exercise helps ensure participants are able to work together to respond to crises across the range of military operations, [Marine Corps Maj. Christian Devine, a U.S. Pacific Command spokesman] said....

U.S. participation in Cobra Gold 12 also supports the United States' and Pacom's [U.S. Pacific Command's] commitment to Thailand, its oldest ally in the region, and to regional partnership, prosperity and security in the Asia-Pacific region, he said.

(Donna Miles, "Cobra Gold 2012 to Promote Partnership, Interoperability," *American Forces Press Service (DOD)*, accessed online September 25, 2012, at http://www.defense.gov/news/newsarticle.aspx?id=66803.)

¹¹⁹ Thailand has another coast on the Andaman Sea, which leads in one direction into the Bay of Bengal and the Indian Ocean, and in another direction to the Strait of Malacca that links the Indian Ocean to the SCS.

¹²⁰ A DOD news article about the 2012 Cobra Gold exercise states:

China has repeatedly asserted that no nation can conduct military activities in its EEZ without prior permission, an argument which I believe will ultimately backfire on a growing Chinese Navy. It is doubtful that China would want to seek the permission of Japan before conducting military surveys in Japan's EEZ, or from the U.S. when sending submarines to circumnavigate Guam, or from Vietnam when conducting military exercises within its EEZ or within the EEZ of its offshore islands. ¹²¹

Another observer states:

China's approach to the normative relationship between coastal states and foreign military power in the EEZ is shortsighted in that it focuses on China's regional objectives, seemingly without regard to the importance of naval power to the security of sea-lanes around the globe. China relies for its economic growth and development on those very sea-lanes. Thus there appears to be a gap between China's expression of antiaccess legal norms and its own global interests, since the logical result of a normative shift from international access to the EEZ toward coastal-state authority to exclude foreign military power would be an expanded zone of instability at sea and increased sanctuary for such destabilizing elements as piracy, human trafficking, and illegal weapons and narcotics trafficking. ¹²²

Whether United States Should Ratify United Nations Convention on the Law of the Sea (UNCLOS)

Another issue for Congress—particularly the Senate—is the impact of maritime territorial and EEZ disputes involving China on the overall debate on whether the United States should become a party to UNCLOS. UNCLOS was adopted by Third United Nations Conference on the Law of the Sea in December 1982, and entered into force in November 1994. The treaty contains multiple provisions relating to territorial waters and EEZs. As of September 21, 2012, 162 nations were party to the treaty, including China and most other countries bordering on the SCS and ECS (the exceptions being North Korea and Taiwan). ¹²³

The treaty and an associated 1994 agreement relating to implementation of Part XI of the treaty (on deep seabed mining) were transmitted to the Senate on October 6, 1994. ¹²⁴ In the absence of Senate advice and consent to adherence, the United States is not a party to the convention and the associated 1994 agreement. During the 112th Congress, the Senate Foreign Relations Committee held four hearings on the question of whether the United States should become a party to the treaty on May 23, June 14 (two hearings), and June 28, 2012. For excerpts from the prepared statements for those hearings, see **Appendix D**.

¹²¹ China's Active Defense Strategy and its Regional Impact, Prepared statement by Stacy A. Pedrozo, CAPT, JAGC, USN1, U.S. Navy Military Fellow, Council on Foreign Relations, Before the U.S.-China Economic & Security Review Commission, United States House of Representatives, First Session, 112th Congress, January 27, 2011, p. 5. (The title page mistakenly shows a date of January 27, 2010.)

¹²² Peter Dutton, "Three Dispute and Three Objectives," Naval War College Review, Autumn 2011: 62.

¹²³ Source: Chronological lists of ratifications of, accessions and successions to the Convention and the related Agreements as at 21 September 2012, accessed September 26, 2012, at http://www.un.org/Depts/los/reference_files/chronological_lists_of_ratifications.htm#The United Nations Convention on the Law of the Sea. A similar list, in alphabetical order by country name, is posted at http://www.un.org/Depts/los/reference_files/status2010.pdf.

¹²⁴ Treaty Document 103-39.

Supporters of the United States becoming a party to UNCLOS argue or might argue one or more of the following:

- The treaty's provisions relating to navigational rights, including those in EEZs, reflect the U.S. position on the issue; becoming a party to the treaty would help lock the U.S. perspective into permanent international law.
- Becoming a party to the treaty would give the United States greater standing for participating in discussions relating to the treaty—a "seat at the table"—and thereby improve the U.S. ability to call on China to act in accordance with the treaty's provisions, including those relating to navigational rights, and to defend U.S. interpretations of the treaty's provisions, including those relating to whether coastal states have a right under UNCLOS to regulate foreign military activities in their EEZs. 125

both U.S. and regional policymakers should seek to create mechanisms to build trust, prevent conflict, and avoid escalation.

First, the United States should ratify UNCLOS; though it voluntarily adheres to its principles and the Obama administration has made a commitment to ratify the convention, the fact that the United States has not yet ratified the treaty lends credence to the perception that it only abides by international conventions when doing so aligns with its national interests. Ratifying UNCLOS would put this speculation to rest. It would also bolster the U.S. position in favor of rules-based behavior, give the United States a seat at the table when UNCLOS signatories discuss such issues as EEZ rights, and generally advance U.S. economic and strategic interests.

(Bonnie S. Glaser, Armed Clash in the South China Sea, Council on Foreign Relations, Center for Preventive Action, April 2012, pp. 7-8.)

Another observer states that

U.S. officials should consider whether it is possible to uphold freedom of navigation while remaining agnostic toward other elements of UNCLOS. A permanent Chinese occupation of Scarborough Shoal would effectively detach part of the Philippine EEZ, as would China's effort to auction off sectors of the Vietnamese EEZ to foreign firms for oil and gas exploration. If China can amend or repeal one part of the law of the sea by fiat, why not others? Obama administration officials should declare that the United States considers the law of the sea indivisible—and renew the push for UNCLOS ratification.

(James R. Holmes. A Competitive Turn: How Increased Chinese Maritime Actions Complicate U.S. Partnerships, Washington, Center for a New American Security, December 2012, East and South China Sea Bulletin 7, p. 5, accessed March 25, 2012, at http://www.cnas.org/files/ documents/flashpoints/CNAS bulletin Holmes ACompetitiveTurn.pdf.)

Another observer states that:

The United States has long sought to establish rules by which all nations can get along and prosper. U.S. policy towards the region currently focuses on establishing a rules-based international system, but it is robbed of moral authority by the failure of the U.S. Senate to ratify the treaty that American political, military and business leaders have embraced (including former Secretaries of State Henry Kissinger, George Shultz, James Baker, Colin Powell and Condoleezza Rice.) 28 The United States already abides by the law's provisions, and the commercial reasons for ratifying UNCLOS are becoming even more important. The main conservative argument that ratification would buttress the creation of a faceless, unaccountable international bureaucracy has some validity; but the best way to address that concern is by joining and then shaping the administrative body. The United States needs to fully participate in shaping effective institutions for global problems: The problems of the East and South China Seas are not simply local problems to be left to the largest local power. More important, the United States cannot be persuasive if it criticizes others for not using the dispute mechanisms of UNCLOS when it has not even ratified the agreement. Thus, the failure to ratify UNCLOS limits the U.S. ability to press for positive resolution of disputes and to establish rules of the road because the United States simply lacks (continued...)

¹²⁵ One observer, for example, states that

- At least some of the ASEAN member states want the United States to become a member of UNCLOS, because they view it as the principal framework for resolving maritime territorial disputes.¹²⁶
- Relying on customary international law to defend U.S. interests in these issues is not sufficient, because it is not universally accepted and is subject to change over time based on state practice.

Opponents of the United States becoming a party to UNCLOS argue or might argue one or more of the following:

- China's ability to cite international law (including UNCLOS) in defending its position on whether coastal states have a right to regulate foreign military activities in their EEZs¹²⁷ shows that UNCLOS does not adequately protect U.S. interests relating to navigational rights in EEZs; the United States should not help lock this inadequate description of navigational rights into permanent international law by becoming a party to the treaty.
- The United States becoming a party to the treaty would do little to help resolve maritime territorial disputes in the SCS and ECS, in part because China's maritime territorial claims, such as those depicted in the map of the nine-dash

(...continued)

credibility.

(Patrick M. Cronin, *Flashpoints: The Way Forward in the East and South China Seas*, Center for a New American Security, East and South China Seas Bulletin #12, March 28, 2013, pp 6-7. See also Patrick M. Cronin and Alexander Sullivan, "America and the South China Sea Challenge," *The Diplomat*, May 3, 2013.)

A May 10, 2013, press report stated:

Chinese scholars have criticized a report by the United States that questions China's Diaoyu Islands baseline announcement, describing it as "slanderous" and "dangerous."

The international relations experts' criticism followed a recent Pentagon report alleging that China began using "improperly drawn straight baseline claims" around the Diaoyu Islands in the East China Sea in September 2012, adding that China's claims are "inconsistent with international law."

The Pentagon report contains wrong information and it may further exacerbate territorial disputes between China and Japan, as well as undermine peace and stability in the Asia-Pacific region, said Qu Xing, head of the China Institute of International Studies.

The United States is not justified to comment on China's drawing of Diaoyu Islands baselines, as it has not joined the United Nations Convention on the Law of the Sea, said Liang Fang, a professor with the University of National Defense.

("Experts Slam U.S. Report Regarding China's Diaoyu Islands Baseline Announcement," *Xinhua*, May 10, 2013, accessed May 16, 2013, at http://news.xinhuanet.com/english/china/2013-05/10/c 132373865.htm.)

"The United States has long been against the ratification of the convention and it is absurd for the country to accuse China of drawing the baselines that is 'inconsistent with international law'," Liang said

¹²⁶ For example, Dino Patti Djalal, Indonesia's ambassador to the United States, in remarks at the Center for Strategic and International Studies (CSIS) in Washington, DC, on December 1, 2011, stated that, in light of the new U.S. emphasis on maritime issues in the region, becoming a party to the treaty "has become a strategic necessity" for the United States. Source: Video of Djalal's remarks accessed online October 4, 2012, at http://csis.org/multimedia/video-bali-debrief-insiders-perspective-november-summits. See the segment between 29:55 and 31:10; the strategic necessity quote itself starts at about 30:30.

¹²⁷ For a discussion of China's legal justifications for its position on the EEZ issue, see, for example, Peter Dutton, "Three Dispute and Three Objectives," *Naval War College Review*, Autumn 2011: 54-55.

line, predate and go well beyond what is allowed under the treaty and appear rooted in arguments that are outside the treaty.

- The United States can adequately support the ASEAN countries and Japan in matters relating to maritime territorial disputes in the SCS and ECS in other ways, without becoming a party to the treaty.
- The United States can continue to defend its positions on navigational rights on the high seas by citing customary international law, by demonstrating those rights with U.S. naval deployments (including those conducted under the FON program), and by having allies and partners defend the U.S. position on the EEZ issue at meetings of UNCLOS parties.

Potential oversight questions for the Congress—particularly the Senate—include the following:

- How would becoming a party to UNCLOS affect the U.S. ability to call on China to act in accordance with the treaty's provisions, including those relating to navigational rights, and to defend U.S. interpretations of the treaty's provisions, including those relating to the EEZ issue?
- How well can the United States defend its positions on preserving the rights, freedoms, and uses of the sea by citing customary international law, by demonstrating those rights with U.S. naval deployments (including those conducted under the FON program), and by having allies and partners defend the U.S. position on the EEZ issue at meetings of UNCLOS parties?

U.S. Arms Sales and Transfers to Philippines or Other Countries

Another issue for Congress concerns U.S. arms sales and transfers to other countries in the region, particularly the Philippines, which currently has limited ability to monitor maritime activity in the SCS on a real-time basis (i.e., maintain so-called maritime domain awareness, or MDA), and relatively few modern ships larger than patrol craft in its navy or coast guard for patrolling its EEZ, which includes Scarborough Shoal and some of the Spratly Islands (see **Figure 4**). One observer states:

Steps could be taken to further enhance the capability of the Philippines military to defend its territorial and maritime claims and improve its indigenous domain awareness, which might deter China from taking aggressive action. Similarly, the United States could boost the maritime surveillance capabilities of Vietnam, enabling its military to more effectively pursue an anti-access and area-denial strategy. Such measures run the risk of emboldening the Philippines and Vietnam to more assertively challenge China and could raise those countries' expectations of U.S. assistance in a crisis. 128

Another observer similarly states that "the United States should continue to boost the capacity of allies and partners to maintain a minimal credible defense. This is particularly critical for issues surrounding maritime forces and information sharing. The main aim should not be to threaten neighbors but to help deter the first shot from being fired."¹²⁹

¹²⁸ Bonnie S. Glaser, *Armed Clash in the South China Sea*, Council on Foreign Relations, Center for Preventive Action, April 2012, p. 5.

¹²⁹ Patrick M. Cronin, *Flashpoints: The Way Forward in the East and South China Seas*, Center for a New American (continued...)

U.S. officials have expressed support for efforts to improve Philippine maritime capabilities. On October 3, 2012, for example, Deputy Secretary of Defense Ashton Carter stated, as part of the U.S. strategic rebalancing toward the Asia-Pacific, "We are focused on building the Philippines' maritime security presence and capabilities, and strengthening their maritime domain awareness."130

The United States has transferred to the Philippines two 3,350-ton Hamilton-class high-endurance cutters that originally entered service with the U.S. Coast Guard in 1967. (Hamilton-class cutters are being phased out of U.S. Coast Guard service as they are replaced by new Legend-class National Security Cutters, or NSCs.) The first Hamilton-class cutter was transferred in May 2011 and entered service with the Philippine Navy in December 2011. The second was transferred in May 2012 and arrived in the Philippines in August 2013. The United States has also transferred to the Philippines an ex-U.S. Navy 390-ton Cyclone-class patrol boat; the ship entered service with the Philippines Navy in 2004. Numerous other ex-U.S. Navy ships (particularly amphibious tank landing ships, or LSTs) were transferred to the Philippine Navy in the 1970s, but only a few of them are still in service.

The Philippines is interested in modernizing its navy and coast guard. On May 21, 2013, Philippine President Benigno Aquino announced a determination to implement a \$1.8 billion plan, first announced in July 2012, to upgrade the country's military, particularly the navy, so as to improve the country's ability to defend its maritime claims against "bullies." According to the report, under the plan, the Philippines by 2017 would acquire two frigates, two antisubmarine warfare (ASW)-capable helicopters, three fast coastal patrol vessels, and eight amphibious assault vehicles. 132 The most significant items in the \$1.8 billion plan reportedly are two Italian frigates and 12 FA-50 fighters from South Korea. ¹³³ On July 1, 2013, Aquino reportedly vowed to rebuild the country's air force with fighter jets, and defense radars and other equipment by 2016. 134

In July 2012, it was reported that the Philippine Coast Guard would acquire 12 new patrol boats from Japan. ¹³⁵ In July 2013, Japan announced a plan for a yen loan to the Philippines to finance the acquisition of 10 (rather than 12) new patrol boats. ¹³⁶ In October 2012, the Philippine Coast

Security, East and South China Seas Bulletin #12, March 28, 2013, p. 8.

^{(...}continued)

¹³⁰ Remarks by Deputy Secretary of Defense [Ashton] Carter at the Woodrow Wilson Center, October 3, 2012, accessed online on October 17, 2012, at http://www.defense.gov/transcripts/transcript.aspx?transcriptid=5130.

¹³¹ Manuel Mogato, "Eyeing China, Philippines Gains U.S. Ship In Military Upgrade," Reuters.com, August 6, 2013; Hrvoje Hranjski, "Philippines Adds 2nd Coast Guard Cutter to Fleet," *Boston.com*, August 6, 2013; "Philippines Vows Intensified Sea Patrols," FoxNews.com (Agence France-Presse), August 6, 2013.

¹³² Cecil Morella, "Philippines To Spend \$1.8B on Defense To Resist 'Bullies," *DefenseNews.com*, May 21, 2013. See also "Manila Confirms Boost to Military Spending," UPI (www.upi.com), May 24, 2013; "Philippines Upgrades Military to End China 'Bullying' in S. China Sea," Global Post (www.globalpost.com), July 3, 2013.

¹³³ "Philippines Set to Buy Two Maestrale Frigates From Italy," *Gulf Times (www.gulf-times.com)*, July 3, 2013; Zachary Keck, "Philippines to Modernize Air Force Amid China Row," The Diplomat (http://thediplomat.com), July 3, 2013.

¹³⁴ "Philippine President Vows To Rebuild Air Force by 2016," DefenseNews.com, July 1, 2013.

¹³⁵ Jerry E. Esplanada, "Philippines to Get 12 New Patrol Boats from Japan," *Philippine Daily Inquirer*, July 30, 2012; Adam Westlake, "Philippine Coast Guard Gets 12 New Patrol Boats From Japan," Japan Daily Press (http://japandailypress.com), July 30, 2012; Jerry E. Esplanada, "Philippines To Get 12 New Patrol Boats From Japan," Philippine Daily Inquirer (http://global nation.inquirer.net), July 30, 2012.

¹³⁶ Kyodo News, "Loan Plan for New Philippines Patrol Ships Unveiled," *The Japan Times*, July 28, 2013.

Guard announced that it would purchase five patrol boats from France.¹³⁷ In November 2012, the Philippines signed an agreement with Canada for the purchase of military equipment.¹³⁸

A July 31, 2013, press report states:

Washington will raise its military assistance to the Philippines by about two-thirds, Manila's foreign ministry said on Wednesday [July 31], helping its oldest security ally in Asia defend vast maritime borders against what it sees as Chinese assertiveness.

Albert Del Rosario said Washington had increased its military assistance package from \$30 million next fiscal year to about \$50 million, the highest level since U.S. troops returned to the Philippines in 2000....

Rosario said the Philippines may acquire a third Hamilton-class cutter to boost its efforts to patrol sea borders in view of recurring standoffs with China over territory in the South China Sea.

The Hamilton-class high endurance cutter is the largest and newest warship in the Philippine Navy. The first two ships were acquired free of charge under the excess defence articles (EDA) under which Washington provides old equipment no longer in active use. But \$25 million was spent to refurbish them....

A senior military official, however, told Reuters that the Philippines may shelve the plan to acquire the third cutter and use the funds to upgrade the two vessels now in its fleet with a missile system.

Since 2002, the United States has provided the Philippines a total of \$312 million in military aid as well as various types of military equipment. ¹³⁹

Potential oversight questions for Congress include the following:

- What kinds of equipment—such as land-based radars, land-based maritime patrol aircraft, unmanned aerial vehicles (UAVs), ships, patrol craft, sea-based helicopters, and command-and-control systems—is the United States offering for sale or transfer to the Philippines to improve the ability of the Philippines to maintain maritime domain awareness and patrol its EEZ?
- Based on expected deliveries to the U.S. Coast Guard of new NSCs, how quickly could additional Hamilton-class cutters be made available for transfer to the Philippines?
- Given the age and the operation and maintenance costs of Hamilton-class cutters, should the United States instead (or additionally) offer the Philippines new-built

¹³⁷ "Canada, Philippines Ink Defense Procurement Deal," *DefenseNews.com* (*Agence France-Presse*), November 11, 2012. (The article discusses an arms sales agreement with Canada but also discusses the reported patrol boat purchase from France.)

¹³⁸ "Canada, Philippines Ink Defense Procurement Deal," *DefenseNews.com* (Agence France-Presse), November 11, 2012.

¹³⁹ Manuel Mogato, "U.S. Raises Military Assistance To The Philippines," *Reuters.com*, July 31, 2013.

- cutters, such as the NSCs, Offshore Patrol Cutters (OPCs), and Fast Response Cutters (FRCs) now being acquired by the U.S. Coast Guard?¹⁴⁰
- How much capacity does the Philippines have for absorbing newly acquired ships, aircraft, and other equipment? How quickly can the Philippines assimilate new equipment, and how well would the Philippines be able to maintain it over time?
- What effect will the acquisition of new equipment have on how the Philippines manages its maritime territorial disputes with China? How might it affect the risk of the United States being drawn into a crisis or conflict between China and the Philippines over maritime territorial disputes in the SCS (see "Risk of United States Being Drawn Into a Crisis or Conflict" above)? How might it affect the need for the United States to station or operate ships and aircraft in the region (see "Stationing and Operations of U.S. Forces in the Region" below)?
- What effect do maritime territorial disputes with China have on potential U.S. arms sales or transfers to other countries in the region, such as Japan, Vietnam, or Malaysia?

U.S. Military Forces

Another issue for Congress concerns the implications of maritime territorial disputes involving China in the SCS and ECS for the stationing and operations of U.S. military forces in the region, and for U.S. military procurement programs.

Stationing and Operations of U.S. Forces in the Region

As part of the U.S. strategic rebalancing to the Asia-Pacific announced in January 2012, U.S. Marines have begun conducting rotational training deployments to Darwin, on Australia's northern coast. In addition, the U.S. Navy will station up to four Navy Littoral Combat Ships (LCSs) at Singapore, at the southern end of the SCS, with the first LCS now there for an initial trial deployment. LCSs displace about 3,000 tons, making them the size of a corvette (i.e., light frigate) or coast guard cutter, and can be equipped (depending their embarked mission modules) to counter small boats or mines or submarines. More generally, U.S. Navy ships, including attack submarines, have begun to make more frequent port calls at Philippine ports.

¹⁴⁰ For more information on NSCs, OPCs (which have not yet entered procurement), and FRCs, see CRS Report R42567, *Coast Guard Cutter Procurement: Background and Issues for Congress*, by Ronald O'Rourke.

One press report about the 12 new patrol boats that the Philippines are to receive from Japan stated that the boats are "a nice step up from the decades-old ships the Philippines usually get from the U.S. military." (Adam Westlake, "Philippine Coast Guard Gets 12 New Patrol Boats From Japan," *Japan Daily Press* (http://japandailypress.com), July 30, 2012) Another press report similarly stated: "Unlike the decades-old and stripped-down ships the Philippines gets from the United States, the 12 patrol boats the Philippine Coast Guard will most likely get from Japan in 2014 'will all be brand-new,' according to a top official of the Japanese Embassy in Manila." (Jerry E. Esplanada, "Philippines To Get 12 New Patrol Boats From Japan," *Philippine Daily Inquirer* (http://global nation.inquirer.net), July 30, 2012).

¹⁴¹ An intention to station LCSs at Singapore was first announced by then-Secretary of Defense Robert Gates in a speech at a conference in Singapore in June 2011; see Address to International Institute for Security Studies (Shangri-La Dialogue), as delivered by Secretary of Defense Robert M. Gates, Shangri-La Hotel, Singapore, June 4, 2011, accessed online October 1, 2012, at http://www.defense.gov/speeches/speech.aspx?speechid=1578.

¹⁴² For more on the LCS program, see CRS Report RL33741, *Navy Littoral Combat Ship (LCS) Program: Background* (continued...)

Since June 2013, it has been reported that the Philippines is interested in providing the United States and Japan with greater access to its military bases. 143

Additional recent developments concerning the stationing or operations of U.S. military forces in the region include the following:

- In July 2013, it was reported that "The Department of Foreign Affairs (DFA) confirmed yesterday [July 30] that unmanned US Navy surveillance planes conduct patrols to help monitor activities in Philippine waters, particularly in the South China Sea. DFA spokesman Raul Hernandez said US drones fly over Philippine waters during joint military exercises with the United States. Hernandez said the joint exercises involve the use of P3C Orion aircraft and are aimed at upgrading the skills of the Armed Forces of the Philippines. "Every now and then, we have military exercises that involve US aircraft. One of the primary purposes is to upgrade the skills of the military in terms of maritime domain awareness as well as search and rescue," Hernandez said." 144
- In June 2013, Japanese ships participated with U.S. Navy ships in joint naval and amphibious exercises off the coast of San Diego. Although Japan in the past had sent troops to train with U.S. Marines, this was the first time that Japanese ships were sent to practice amphibious skills. 145
- Also in June 2013, it was reported that a U.S. Navy frigate would conduct a joint naval maneuver with a Philippine Navy frigate near Scarborough Shoal as part of a larger annual U.S.-Philippine naval exercise called Cooperation Afloat Readiness and Training (CARAT).¹⁴⁶

...........

and Issues for Congress, by Ronald O'Rourke.

^{(...}continued)

¹⁴³ See, for example, "Philippines Wants To Give US, Japan Access To Bases," *DefenseNews.com*, June 27, 2013; Manuel Mogato, "Manila Plans Air, Naval Bases At Subic With Access For U.S., Officials Says," *Reuters.com*, June 26, 2013; Norman P. Aquino and Joel Guinto, "Philippines Boosts Defense Ties to Counter China on Sea Disputes," Bloomberg News, June 27, 2013; Floyd Whaley, "U.S. Seeks Expanded Role For Military In Philippines," *New York Times*, July 13, 2013; Jose Katigbak, US Access To AFP Bases Key to Phl Defense," *Philippine Star*, July 14, 2013; Manuel Mogato, "Manila, Washington Widen Talks For Military Deal," *Reuters.com*, July 16, 2013; Gina Harkins and Sam Fellman, "Return to Subic Bay; USN Wants To Expand Philippine Presence, Create Temporary Base," *Defense News*, July 29, 2013: 16; "Philippines Seek Talks on Expanding U.S. Access to its Military Bases," *VOA [Voice of America] News*, August 8, 2013.

¹⁴⁴ Pia Lee-Brago, "US Assisting Phl in Sea Patrol—DFA," *Philippine Star* (www.philstar.com), July 31, 2013. See also Dario Agnote, "U.S. Surveillance Planes Conduct Patrols in South China Sea," *ABS-CBN News* (www.abs-cbnnews.com), July 29, 2013.

¹⁴⁵ Jeanette Steele, "Times Tense, Japan Trains For Beach Landings," *UTSan Diego.com*, June 10, 2013; Gretel C. Kovach, "Dawn Blitz: U.S. And Japanese Storm Island," *U-T San Diego*, June 18, 2013; Associate Press, "Japan Holds Unprecedented Military Exercise in U.S.," *Asahi Shimbun*, June 10, 2013; Alexander Martin, "Japan's Involvement in U.S. Military Drill 'Unprecedented,'" *Japan Real Time (Wall Street Journal)* (http://blogs.wsj.com/japanrealtime/), June 4, 2013.

¹⁴⁶ Jaime Laude, "US, Phl in Joint Naval Exercise Near Panatag," *Philippine Star* (www.philstar.com), June 26, 2013. See also Frances Mangosing, "BRP Del Pilar To Join US-PH War Games Near Panatag," *Inquirer.net*, June 26, 2013; "Philippines, US To Hold Exercises Near Disputed Reef," Agence France-Presse, June 20, 2013.

- Also in June 2013, it was reported that U.S. military personnel had trained Philippine military personnel in the use of small unmanned aerial vehicles (UAVs) for surveillance operations.¹⁴⁷
- On October 3, 2012, Deputy Secretary of Defense Ashton Carter stated, as part of the U.S. strategic rebalancing toward the Asia-Pacific, "With the Philippines, we are exploring options for rotational force deployments in priority areas." 148
- In August and September 2012, U.S. Marines conducted joint exercises with Japanese troops to sharpen the skills of the Japanese troops for expelling opposing forces from remote islands. Although U.S. and Japanese forces often train together, this reportedly was the first U.S.-Japan exercise devoted to island defense. A subsequent U.S.-Japan military exercise in November 2012 reportedly was conducted while leaving out a planned a joint amphibious landing on a remote island that was to form one of the exercise's key elements. 150
- On August 27, 2012, it was reported that the U.S. Navy was sending P-3s to the Philippines. The report stated that the Navy declined to specify the number of P-3s involved, but that the aircraft "are believed to be sent over to help keep an eye on China and territorial disputes it is having with its neighbors in the south Pacific" 151
- An August 8, 2012, press report stated that the United States has decided to use RQ-4 Global Hawk land-based unmanned aerial vehicles (UAVs) to monitor Chinese activity around the Senkaku Islands, and also conduct surveillance around Okinawa.

U.S. Weapon Acquisition Programs

U.S. military operations in connection with maritime territorial and EEZ disputes involving China might have implications for U.S. weapon acquisition programs, including programs for acquiring land-based aircraft and UAVs for conducting surveillance of the SCS and ECS, and programs for acquiring non-lethal weapons for U.S. Navy surface ships.

^{147 &}quot;US Trains Philippines On Drones Amid China Fears," DefenseNews.com, June 28, 2013.

Remarks by Deputy Secretary of Defense [Ashton] Carter at the Woodrow Wilson Center, October 3, 2012, accessed online on October 17, 2012, at http://www.defense.gov/transcripts/transcript.aspx?transcriptid=5130.

¹⁴⁹ See, for example, Yuka Hayashi, "U.S., Japan Train For Island Defense," *Wall Street Journal*, September 25, 2012: 12.

¹⁵⁰ Martin Fackler, "U.S. And Japan Begin Huge Military Drill, Minus Key Part," *NYTimes.com*, November 5, 2012; Mark McDonald, "Despite Tensions, U.S. And Japan Begin A New Set Of War Games," *IHT Rendezvous (NYTimes.com)*, November 4, 2012.

¹⁵¹ "Navy P-3 South Pacific," *Defense Daily*, August 27, 2012: 4. A September 2, 2012, press report stated that the United States had sent a P-3 for a different purpose—as part of a U.S.-Australian Coast Watch South project that is intended to improve the ability of the Philippines to monitor its southern waters, particularly for purposes of tracking movements of terrorists and international crime syndicates. (Jaime Laude, "US To Deploy Spy Plane In 5-Day Sea Exercises," *Philippine Star*, September 2, 2012.)

¹⁵² J. Michael Cole, "US To Deploy Drones Over Diaoyutais," *Tapei Times (Taiwan)*, August 8, 2012. (The Senkaku Islands are known in Taiwan as the Diaoyutai islands.)

Potential Oversight Questions for Congress

Potential oversight questions for Congress include the following:

- What additional actions regarding the stationing or operations of U.S. forces in the region is the Administration planning? Is the Administration keeping Congress informed of these plans on a full and timely basis?
- How much are changes in the stationing and operations of U.S. forces in the region being driven by maritime territorial and EEZ disputes involving China, and how much are they driven by other regional factors, such as a general concern over China's military modernization effort?
- Should additional U.S. ships or aircraft be stationed at locations close to the SCS or ECS? Should forward-deployments of U.S. naval forces to the SCS or ECS be reduced, increased, or maintained at current levels?
- How might changes in the stationing and operations of U.S. forces in the region affect the potential need for arms sales and transfers to the Philippines or other countries in the region (see "U.S. Arms Sales and Transfers to Philippines or Other Countries" above)? How might they affect the behavior of China, Japan, the Philippines, and Vietnam regarding their maritime territorial disputes?
- Are Japanese and ASEAN (particularly Philippine) expectations regarding future stationing and operations of U.S. forces in the region aligned with U.S. expectations?
- Are U.S. decisions regarding the stationing and operations of U.S. forces in the region adequately guided by strategy, with a clearly defined end state and measures of success?
- Are planned procurement numbers of Global Hawk UAVs, other UAVs, and land-based P-8 maritime patrol aircraft sufficient for performing surveillance operations in the SCS or ECS while leaving enough to adequately perform missions in other parts of the world?
- What kinds of non-lethal weapons are on board U.S. Navy surface ships operating in the SCS or ECS? Should these ships be equipped with additional non-lethal weapons so as to give them a greater array of options for exerting force in a confrontation against other ships in the SCS or ECS without resorting to lethal weapons?
- What are the intended operations of the LCSs that are to be stationed at Singapore? Would these LCSs benefit from having equipment that is different from, or in addition to, standard LCS equipment?

Interpreting China's Rise

Another issue for Congress is what China's actions regarding the maritime territorial and EEZ disputes might mean for interpreting the significance of China's rise as an economic and military power, particularly in terms of China's willingness to accept international norms and operate within an international rules-based order. In a speech at China's Central Party School in Beijing on September 6, 2012, for example, Singapore Prime Minister Lee Hsien Loong stated:

ASEAN and China have wider interests at stake in the South China Sea issue too, besides sovereignty and maritime rights. Many countries are watching us closely. They will read how China deals with difficult bilateral problems with its neighbours as a sign of what China's rise means for the world. 153

On this issue, one observer states, "I have come to believe we are testing a proposition in the South China Sea—whether might makes right.... In short, Beijing is deploying superior power in an effort to repeal basic geometry and clearly written treaty law." This same observer states, regarding China's dispute with Japan over the Senkaku islands, that "Beijing is using a minor dispute to establish a major principle, namely that it can unilaterally reopen old controversies and change their terms without bothering with pesky negotiations," and, more generally, that

Modifying the rules of the U.S.-led order in Asia—particularly those allocating jurisdiction over geographic features—appears to be China's goal. Proscribing activities such as surveillance flights, underwater surveys and aircraft-carrier flight operations could well be on Beijing's long-term agenda. ¹⁵⁶

Another observer states that

Underlying the concern of other states about China's behavior and international law perspectives is the question of what kind of major power China will become as it continues to rise. Will it use its increased power to achieve only its own interests, at the expense of the important interests of others? If so, this is a win-lose path that is likely to lead to continued tensions and possibly even conflict. Or will China undertake a more active leadership role from within the current architecture of norms, institutions, and international law and seek to develop win-win solutions to problems of overlapping interests?

(Peter Dutton, "Three Dispute and Three Objectives," *Naval War College Review*, Autumn 2011: 63.)

In my view China has been very forthcoming about its purposes and principles. It wants to modify the Asian system to better suit China's interests. This is what great powers do. The United States modified the system in the Western Hemisphere during the age of the Monroe Doctrine. A strong, confident China will use military power and the diplomatic clout that flows from it to uphold its core interests. Recovering every inch of soil once ruled by dynastic China is one goal. So is modifying the law of the sea so that coastal states exercise the same prerogatives throughout their exclusive economic zones that they exercise in their territorial seas. In effect Beijing would repeal the freedom of the seas of which Grotius once wrote—in Asia, at least. Carving out a zone of maritime exceptionalism also sits at the top of the agenda. If successful, this strategy would upset the liberal order over which the United States and its navy have presided since 1945.

(James R. Holmes, "What To Fear: China's Strength or Weakness?" *The Diplomat* (http://thediplomat.com), November 15, 2012, accessed November 21, 2012, at http://thediplomat.com/the-naval-diplomat/2012/11/15/what-to-fear-chinas-strength-or-weakness/.)

¹⁵³ Speech by Prime Minister Lee Hsien Loong At Central Party School on 6 Sep[tember] 2012, "China and the World—Prospering Progressing Together," English version, paragraph 35. Another observer, in discussing maritime territorial and EEZ disputes involving China, states:

¹⁵⁴ James R. Holmes, "A Bold Stand in the South China Sea," *The Diplomat/The Naval Diplomat* (http://thediplomat.com/the-naval-diplomat), August 2, 2012, accessed October 3, 2012, at http://thediplomat.com/the-naval-diplomat/2012/08/02/a-bold-stand-in-the-south-china-sea/.

¹⁵⁵ James R. Holmes, "The Arc of Chinese Strategy" *The Diplomat* (http://thediplomat.com), March 1, 2013, accessed march 22, 2013, at http://thediplomat.com/the-naval-diplomat/2013/03/01/the-arc-of-chinese-strategy/.

¹⁵⁶ James R. Holmes. A Competitive Turn: How Increased Chinese Maritime Actions Complicate U.S. Partnerships, Washington, Center for a New American Security, December 2012, East and South China Sea Bulletin 7, pp. 2-3, accessed March 25, 2012, at http://www.cnas.org/files/documents/flashpoints/
CNAS bulletin Holmes ACompetitiveTurn.pdf. This observer also states:

the US concern most widely understood and repeated is the potential threat to "freedom of navigation".... This, however, is not the real issue. It is really about bullying....

... what the US government should be talking about is making the world safe from unlawful international coercion....

In effect, this is a struggle between two visions of international order for Asia. The US vision includes a system of norms and international laws that ensure, among other things, that small states are protected from predation by larger states and that dispute resolution procedures should be fair.

China, on the other hand, appears to favor restoring a Chinese sphere of influence in East and Southeast Asia such as the Middle Kingdom enjoyed anciently. Under this arrangement, the rules of international interaction would reflect basic Chinese interests. Beijing would expect regional governments not to take major decisions that run contrary to Chinese preferences. Beijing's current unwillingness to base Chinese claims in the Law of the Sea treaty may reflect the sentiment that this mostly Western-written body of law will not be needed when China resumes its historical position of regional dominance.

Some observers see the China-US contention over the South China Sea as simply a squabble between two great powers that are both seeking regional domination. Each is acting in its respective hegemonic self-interest rather than in defense of some higher principle. In this case, however, US intervention is clearly aligned with the interests of the Southeast Asian countries, which seek to avoid domination by China or any other great power. China is trying to implement a might-makes-right order, while the United States is trying to ensure that smaller countries do not get steamrolled. This is the real issue, and US officials should make it clear. ¹⁵⁷

Another observer states:

What [China's] words (and actions) reveal is that it continues to regard the sea as *territory*, as compared the Western view that has prevailed for the past 300 years of the sea as space open to all subject only to limited restrictions. China attempted to assert its view during the negotiations which resulted in the 1982 UN Convention on the Law of the Sea (UNCLOS) but failed to have it accepted. Some states are nonetheless sympathetic to its position and, while none assert it as vigorously as China, may well be tempted to follow its lead if it crushes the objections of its neighbors and gains the level of control over the South China Sea to which it feels it is entitled. If its does, and its 'blue water' naval capability expands, then it is likely it will be able to subtly shift the international rules governing the maritime domain in its favor. ¹⁵⁸

Another set of observers states, regarding the dispute over the Spratly Islands, that

The larger point is that the PRC has not personified the Rule of Law in this case, or in others related to maritime borders, and wants to be able to 'cherry pick' which provisions of international treaties it will willingly comply with, and which it will not. That is behavior unbecoming of a rising global power and will make states which are signatories to treaties with the PRC wonder if its signature is worth the paper it is printed on. This cannot be in the

¹⁵⁷ Denny Roy, "South China Sea: Not Just About 'Free Navigation," *Asia Pacific Bulletin*, August 14, 2012, accessed online October 2, 2012, at http://www.eastwestcenter.org/publications/south-china-sea-not-just-about-free-navigation.

¹⁵⁸ Martin Murphy, "Deep-Water Oil Rigs as Strategic Weapons," accessed online October 3, 2012, at http://www.murphyonpiracy.com/2012/09/05/deep-water-oil-rigs-as-strategic-weapons/. Italics as in original.

PRC's long-term interest. While it is too early to say whether the Philippine arbitration claim will prevail in court, the PRC will certainly not prevail in the court of international public opinion. ¹⁵⁹

Another observer states, regarding the dispute over the Spratly Islands, that

For the moment, the battle is localized to the [international arbitral tribunal's] courtroom, where coming months will see Manila and Beijing spar over whether China's regional claims are, in fact, legitimate. That battle is momentous wherever it might be held, though. At stake is nothing less than the shape of the international legal order in Asia, which China is busy refashioning to best suit its expanding interests and growing geopolitical ambitions.

As such, the outcome of Manila's legal gambit will serve as a barometer of whether the international community is prepared to challenge China's reception of Asia's prevailing legal order or whether the region, and the world, will be shaped by China's version in the years ahead. ¹⁶⁰

Another observer states that

Ironically, the very "might makes right" approach that that Chinese official statements and media attribute constantly to the U.S. is manifested clearly in Beijing's own dealings with its less-powerful neighbors. China's unwillingness to limit itself to peaceful means in this regard poses significant challenges to its neighbors' security and America's regional position. China's approach also undermines the accepted norms related to freedom of navigation, surveying and resource access that sustain today's international system. ¹⁶¹

Another observer states that

in January 2013, when the Philippines opted to clarify its maritime disputes with China through compulsory third-party arbitration, China summarily rejected the process and elected not to participate. The arbitration will continue, but without the Chinese even attempting to explain why they believe the UNCLOS provision for compulsory arbitration does not apply.22 While it may be difficult for China to ignore the ultimate verdict (especially if it casts serious legal doubt on China's nine-dashed line, for instance), it is worrisome that key countries seem to reject international law.

Another observer states:

While I agree that remaking the world in China's image is not, strictly speaking, a Chinese goal, I do believe that China wants in many ways to except itself out of the rules and norms that underpin the current order. In turn, I believe that at the very least it is a Chinese goal to establish an East Asian order that is either dominated by Chinese preferences or, minimally, that accommodates them. Further, given China's sheer size and heft within global affairs, I

¹⁵⁹ Daniel Wagner and Edsel Tupaz, "China, the Philippines and the Rule of Law," *HuffingtonPost.com*, January 23, 2013, accessed March 25, 2013, at http://www.huffingtonpost.com/daniel-wagner/china-philippines-rule-law b 2533736.html.

¹⁶⁰ Ilan Berman, "China Tests the Limits of the Law of the Sea," Washington Times, February 4, 2013.

¹⁶¹ Andrew Erickson, "China's Military Budget Bump: What it Means," *China Real Time Report, Wall Street Journal* (http://blogs.wsj.com/chinarealtime/, March 5, 2013, accessed April 9, 2013, at http://blogs.wsj.com/chinarealtime/2013/03/05/chinas-military-budget-bump-what-it-means/.

¹⁶² Patrick M. Cronin, *Flashpoints: The Way Forward in the East and South China Seas*, Center for a New American Security, East and South China Seas Bulletin #12, March 28, 2013, p. 4.

believe that since one of the foundational elements of the current global system is its increasing inclusiveness under a single framework, for China to seek national or regional exceptionalism is to remake the system itself. 163

A June 9, 2013, press report states:

Over the last few years, China's maritime conflict with its neighbors has taken the shape of such minor but contained skirmishes: standoffs between ships, boat collisions, arrests of fishermen, cat-and-mouse games between aircraft over disputed territory. But the quickening pace of these encounters points to what experts see as China's fundamental strategy—using the seas as the stage on which to prove itself as Asia's dominant power.

China has set off on a bold mission to control the waters around it, sparking regional tensions that could last decades, policymakers and security experts say. Amid recent signals that Beijing's new leadership views maritime power as a fundamental national goal and is willing to spar over a massive area of water that swings from Southeast Asia to Japan and reaches into the Pacific Ocean, those experts increasingly warn that China's rise will be contentious, not peaceful. ¹⁶⁴

Another observer states that

Beijing's massive military buildup, refusal to agree to multilateral solutions for resolving disputes, and unwillingness to restrain its fishermen all raise significant fears that China's leadership sees the world in 19th-century terms. ¹⁶⁵

Potential oversight questions for Congress include the following:

- What do China's actions regarding the maritime territorial and EEZ disputes indicate in terms of China's willingness to accept international norms and operate within an international rules-based order? What is the Administration's view on this question?
- Has the Administration adequately communicated to China that China's actions
 regarding the maritime territorial and EEZ disputes are being taken into account
 by U.S. and other observers in assessing whether China is willing to accept
 international norms and operate within an international rules-based order?
- What would be the potential implications for U.S. policy if China does not, on these disputes, want to accept international norms and rules?

U.S. Relations with Countries in the Region

Another issue for Congress concerns how U.S. diplomacy regarding maritime territorial and EEZ disputes involving China plays into overall U.S. relations with China and other countries in the region. In response to the recent intensification of some of these disputes, U.S. officials have devoted more attention to them as part of overall U.S. diplomacy toward the region. In general,

¹⁶³ Peter Dutton, Professor and Director, China Maritime Studies Institute, U.S. Naval War College, in an April 15, 2013, email to CRS and other recipients, quoted here with Dutton's permission.

¹⁶⁴ Chico Harlan, "Seeking Dominance, China Asserts Grip On Disputed Territories," Washington Post, June 9, 2013:8

¹⁶⁵ Michael Auslin, "Team Obama Plays Small Ball In U.S.-China Talks," Wall Street Journal, July 11, 2013: 13.

the intensification of the disputes and the increased attention paid to them by U.S. officials have added tension to the U.S.-Chinese relationship while strengthening U.S. relations with other countries in the region, particularly the Philippines and Vietnam. Indeed, the issue of territorial disputes in the SCS and ECS involving China appears to be one of the most important drivers of improved U.S. ties in recent years with the Philippines and Vietnam.

U.S. relations with China, Japan, the Philippines, Vietnam, and other countries in the region are affected by many factors, and are covered in depth in other CRS reports. For purposes of this CRS report, potential oversight issues for Congress include the following:

- Are U.S. officials giving too little weight, too much weight, or about the right amount of weight to maritime territorial and EEZ disputes in the SCS and ECS involving China in overall U.S. diplomacy toward the region? Should the United States play a more active role or a less active role in promoting a resolution to the maritime territorial disputes?
- To what degree are maritime territorial disputes involving China becoming a barrier to U.S.-Chinese cooperation on other issues? To what degree are they acting to improve U.S. ties with Japan, the Philippines, Vietnam, and other countries the region? Are U.S. officials appropriately balancing the potential for increased tensions with China against improved ties with these other countries in their diplomacy regarding maritime territorial disputes involving China?
- How does U.S. diplomacy on maritime territorial disputes involving China affect the behavior of China toward Japan and the ASEAN countries, and vice versa? What effect might this have on the risk of these disputes escalating into a crisis or conflict?
- Has the United States been effective in its engagement with regional multilateral organizations such as ASEAN?

Economic Interests

Another issue for Congress concerns the effect of maritime territorial and EEZ disputes involving China on U.S. economic interests, including oil and gas exploration in the SCS and ECS by U.S. firms, and on international shipping through the SCS and ECS, which represents a large fraction of the world's seaborne trade, including a significant percentage of oil shipped from the Persian Gulf to China, Japan, and other countries in the region.

Oil and Gas Exploration

Maritime territorial disputes in the SCS and ECS have led to disputes between countries in the region over offshore oil and gas leasing rights, which creates uncertainty and risk for U.S. firms that may want to participate in offshore oil and gas exploration activities in the area. At a July 15, 2009, hearing before the Senate Foreign Relations Committee on maritime disputes and sovereignty issues in East Asia, Scot Marciel, then-Deputy Assistant Secretary of State, Bureau of East Asian and Pacific Affairs, stated that

¹⁶⁶ See "Broader Regional Context" in "Background" for citations to CRS reports covering U.S. relations with various individual countries in the region.

Starting in the summer of 2007, China told a number of U.S. and foreign oil and gas firms to stop exploration work with Vietnamese partners in the South China Sea or face unspecified consequences in their business dealings with China.

We object to any effort to intimidate U.S. companies. During a visit to Vietnam in September 2008, then-Deputy Secretary of State John Negroponte asserted the rights of U.S. companies operating in the South China Sea, and stated that we believe that disputed claims should be dealt with peacefully and without resort to any type of coercion. We have raised our concerns with China directly. Sovereignty disputes between nations should not be addressed by attempting to pressure companies that are not party to the dispute. ¹⁶⁷

One approach for managing the issue is for parties to pursue joint ventures for the leasing of oil rights in areas of unresolved territorial sovereignty. One set of observers states:

A key component of China's position in the South China Sea (for the Spratly Islands in particular) has been "setting aside the disputes and engaging in joint development". Deng Xiaoping first proposed this to Filipino Vice President Salvador Laurel during his visit in June 1986. Since then, Beijing has repeatedly used the term "joint development" when accusing other claimants of unilaterally developing natural resources in the region. Officials and analysts have defended the proposal by saying that China is making a tremendous compromise by offering joint development of a region that legally belongs to it, and that unilateral development efforts by Vietnam, Malaysia and Philippines can be seen as a complete rejection of Chinese good-will.

Resource cooperation is another preventive option [to avert a crisis and conflict in the SCS] that is underutilized by claimants in the South China Sea. Joint development of petroleum resources, for example, could reduce tensions between China and Vietnam, and between China and the Philippines, on issues related to energy security and access to hydrocarbon resources. Such development could be modeled on one of the many joint development arrangements that exist in the South and East China seas.

(Bonnie S. Glaser, *Armed Clash in the South China Sea*, Council on Foreign Relations, Center for Preventive Action, April 2012, p. 6.)

Two other observers state:

Privately, some chief executives of Chinese energy companies have spoken recently of their desire to form offshore joint ventures with western companies. Such joint exploitation could proceed by means of agreements resting expressly on a "without prejudice" basis — where companies, and the states in which they are domiciled, would make clear that mutual oil and gas exploration and production would occur "without prejudice" to their parent country's sovereign claims. The competing claimant countries could agree among themselves as to which companies might participate in extraction in the areas in dispute.

In the current climate, companies are unlikely on their own to reach such understandings.... Why doesn't the photo-op "East Asia Summit", which the US and China attend, appoint a panel of eminent people from nations with no claim to the disputed sea? They should be tasked to propose a solution modelled on the Antarctic one, with formulae dividing the energy profits. As the saying goes: "30 per cent of something is a lot better than 100 per cent of nothing."

(James Clad and Robert Manning, "What Roosevelt Would Do In The South China Sea," *Financial Times*, September 5, 2012: 9. (The reference in the title is to President Theodore Roosevelt, who brokered a peace agreement between Russia and Japan in 1906.)

_

¹⁶⁷ [Statement of] Deputy Assistant Secretary Scot Marciel, Bureau of East Asian & Pacific Affairs, U.S. Department of State, before the Subcommittee on East Asian and Pacific Affairs, Committee on Foreign Relations, United States Senate, July 15, 2009, [hearing on] Maritime Issues and Sovereignty Disputes in East Asia, p. 4.

¹⁶⁸ One observer, for example, states that

Beijing has failed to implement any joint development plan [in the SCS] with other claimants since the launch of the proposal, which has been rejected primarily because of the precondition China set—that the other claimants must accept Chinese sovereignty over the disputed territories before joint development is discussed or implemented. Beijing's interpretation of "joint" means that China must be a partner in every single joint project, which is very difficult for the other claimants to accept. In the one case where agreement was reached with the Philippines and Vietnam, the proposal ultimately failed due to public hostility against it in the Philippines. Other claimants have never accepted this condition but China has failed to come up with any viable alternatives. Most South East Asian claimants do not see the grounds for joint development at all. In their views, the Spratly Islands are their territory and there is no need to share it with any other countries. ¹⁶⁹

At a September 20, 2012, hearing before the East Asian and Pacific Affairs subcommittee of the Senate Foreign Relations Committee, Kurt Campbell, the Assistant Secretary of State for East Asian Pacific Affairs, testified in his prepared statement:

We also encourage relevant parties to explore new cooperative arrangements for managing the exploitation of resources in the South China Sea. For example, as Secretary Clinton discussed at the ASEAN Regional Forum this July in Cambodia, this could include equitable joint exploration and exploitation arrangements for hydrocarbon resources in areas of unresolved claims. Joint exploration would not only allow claimants to reap material benefits, but could also help to build the habits of cooperation and collaboration that will ultimately be needed to resolve these disputes. ¹⁷⁰

During his spoken remarks at the hearing, he referred to the above point and also stated:

In 2008 Japan and China agreed to develop oil and gas resources in waters near the Senkaku Islands in an effort to focus on the benefits of economic cooperation. This cooperation was cut short in 2010 when a Chinese fishing captain rammed a Japanese Coast Guard vessel near the islands.¹⁷¹

The failure of the above-mentioned China-Japan energy cooperation agreement has led some observers to question whether it is a feasible model for use in the SCS.

Commercial Shipping

Many discussions of the maritime territorial disputes in the SCS and ECS note that the disputed territories sit astride major commercial shipping lanes. China has stated that it has no intention of interfering with international shipping going through the area. Skeptics might argue that China could change its intentions at a future point, and that China showed an apparent willingness to use trade flows as a source of leverage in dispute with Japan in late 2010, when China halted shipments of rare earth materials to Japan following Japan's arrest and detention of the captain of

.

¹⁶⁹ International Crisis Group, *Stirring Up the South China Sea ([Part] I)*, Asia Report Number 223, April 23, 2012, pp. 29-30.

¹⁷⁰ Testimony [prepared statement] of Kurt Campbell, Assistant Secretary of State Bureau of East Asian and Pacific Affairs, U.S. Department of State, Before the Senate Foreign Relations Committee, Subcommittee on East Asian and Pacific Affairs, September 20, 2012, [on] Maritime Territorial Disputes and Sovereignty Issues in Asia, p. 5.

¹⁷¹ Transcript of hearing. For further discussion of the issue, see Clive Schofield, ed., *Maritime Energy Resources in Asia, Legal Regimes and Cooperation*, Seattle, National Bureau of Asian Research, NBR Special Report #37, February 2012, 160 pp.

a Chinese fishing vessel that had rammed two Japanese coast guard ships. ¹⁷² The cost of shipping items through the SCS or ECS could also be affected during a crisis or conflict in the region by an increase in insurance rates for ships moving through the area.

Potential Oversight Questions for Congress

Potential oversight questions for Congress include the following:

- To what extent have the interests of U.S. gas and oil exploration companies been affected by maritime territorial disputes involving China?
- What is the likelihood that China might take actions to interfere with non-Chinese shipping moving through the SCS and ECS during a crisis or conflict over disputed maritime territories in the SCS or ECS?

Legislative Activity in 113th Congress

S.Res. 167 (Agreed to by the Senate)

S.Res. 167 was introduced in the Senate on June 10, 2013, reported without amendment, with a preamble, and without a written report on June 25, 2013, and agreed to by the Senate by unanimous consent without amendment and an amended preamble on July 29, 2013. The text of S.Res. 167 as agreed to by the Senate is as follows:

RESOLUTION

Reaffirming the strong support of the United States for the peaceful resolution of territorial, sovereignty, and jurisdictional disputes in the Asia-Pacific maritime domains.

Whereas the maritime domain of the Asia-Pacific region includes critical sea lines of communication and commerce between the Pacific and Indian oceans;

Whereas the United States has a national interest in freedom of navigation and overflight in the Asia-Pacific maritime domains, as provided for by universally recognized principles of international law;

Whereas the United States has a national interest in the maintenance of peace and stability, open access by all to maritime domains, respect for universally recognized principles of international law, prosperity and economic growth, and unimpeded lawful commerce;

Whereas although the United States does not take a position on competing territorial claims over land features and maritime boundaries, it does have a strong and long-standing interest in the manner in which disputes in the South China Sea are addressed and in the conduct of the parties;

¹⁷² For additional discussion of this incident, see CRS Report R42510, *China's Rare Earth Industry and Export Regime: Economic and Trade Implications for the United States*, by Wayne M. Morrison and Rachel Tang. See also the discussion of the incident in CRS Report RL33436, *Japan-U.S. Relations: Issues for Congress*, coordinated by Emma Chanlett-Avery.

Whereas the United States has a clear interest in encouraging and supporting the nations of the region to work collaboratively and diplomatically to resolve disputes without coercion, without intimidation, without threats, and without the use of force;

Whereas the South China Sea contains great natural resources, and their stewardship and responsible use offers immense potential benefit for generations to come;

Whereas in recent years, there have been numerous dangerous and destabilizing incidents in this region, including Chinese vessels cutting the seismic survey cables of a Vietnamese oil exploration ship in May 2011; Chinese vessels barricading the entrance to the Scarborough Reef lagoon in April 2012; China issuing an official map that newly defines the contested 'nine-dash line' as China's national border; and, since May 8, 2013, Chinese naval and marine surveillance ships maintaining a regular presence in waters around the Second Thomas Shoal, located approximately 105 nautical miles northwest of the Philippine island of Palawan;

Whereas the Association of Southeast Asian Nations (ASEAN) has promoted multilateral talks on disputed areas without settling the issue of sovereignty, and in 2002 joined with China in signing a Declaration on the Conduct of Parties in the South China Sea that committed all parties to those territorial disputes to 'reaffirm their respect for and commitment to the freedom of navigation in and over flight above the South China Sea as provided for by the universally recognized principles of international law' and to 'resolve their territorial and jurisdictional disputes by peaceful means, without resorting to the threat or use of force';

Whereas Japan and Taiwan reached an agreement on April 10, 2013, to jointly share and administer the fishing resources in their overlapping claimed exclusive economic zones in the East China Sea, an important breakthrough after 17 years of negotiations and a model for other such agreements;

Whereas other incidences of the joint administrations of resources in disputed waters in the South China Sea have de-escalated tensions and promoted economic development, such as Malaysia and Brunei's 2009 agreement to partner on exploring offshore Brunei waters, with drilling in offshore oil and gas fields off Brunei beginning in 2011; and Thailand and Vietnam's agreement to jointly develop areas of the Gulf of Thailand for gas exports, despite ongoing territorial disputes;

Whereas, on June 21, 2013, the Governments of the People's Republic of China and Vietnam announced that they had agreed to set up and use an emergency fishery hotline to inform each other of any detainment involving fishermen or boats within 48 hours, to help quickly resolve disputes and as part of efforts to prevent future incidents from derailing ties, and the Governments of the People's Republic of China and Indonesia on May 2, 2013, agreed to establish a hotline for incidents in their disputed waters;

Whereas the Government of the Republic of the Philippines states that it 'has exhausted almost all political and diplomatic avenues for a peaceful negotiated settlement of its maritime dispute with China' and in his statement of January 23, 2013, Republic of Philippines Secretary of Foreign Affairs Del Rosario stated that therefore 'the Philippines has taken the step of bringing China before the Arbitral Tribunal under Article 287 and Annex VII of the 1982 Convention on the Law of the Sea in order to achieve a peaceful and durable solution to the dispute';

Whereas, in January 2013, a Chinese naval ship allegedly fixed its weapons-targeting radar on Japanese vessels in the vicinity of the Senkaku islands, and, on April 23, 2013, eight

Chinese marine surveillance ships entered the 12-nautical-mile territorial zone off the Senkaku Islands, further escalating regional tensions;

Whereas, on May 8, 2013, the Chinese Communist Party's main newspaper, The People's Daily, published an article by several Chinese scholars questioning Japan's sovereignty over Okinawa, where key United States military installations are located which contribute to preserving security and stability in the Asia-Pacific region;

Whereas the Government of the People's Republic of China has recently taken other unilateral steps, including 'improperly drawing' baselines around the Senkaku Islands in September 2102, which the 2013 Annual Report to Congress on Military and Security Developments Involving the People's Republic of China found to be 'inconsistent with international law', and maintaining a continuous military and paramilitary presence around the Senkaku Islands;

Whereas, on April 27, 2013, Chinese Foreign Ministry spokeswoman, Hua Chunying, was quoted as saying, 'The Diaoyu Islands are about sovereignty and territorial integrity. Of course it's China's core interest.';

Whereas although the United States does not take a position on the ultimate sovereignty of the Senkaku Islands, the United States Government acknowledges that they are under the administration of Japan and opposes any unilateral actions that would seek to undermine such administration, affirms that the unilateral actions of a third party will not affect the United States acknowledgment of the administration of Japan over the Senkaku Islands, remains committed under the Treaty of Mutual Cooperation and Security to respond to any armed attack in the territories under the administration of Japan, and has urged all parties to take steps to prevent incidents and manage disagreements through peaceful means;

Whereas, on August 3, 2012, a Department of State spokesperson expressed concern over 'China's upgrading of the administrative level of Sansha City and the establishment of a new military garrison there,' encouraged ASEAN and China 'to make meaningful progress toward finalizing a comprehensive Code of Conduct,' and called upon claimants to 'explore every diplomatic or other peaceful avenue for resolution, including the use of arbitration or other international legal mechanisms as needed';

Whereas the United States recognizes the importance of strong, cohesive, and integrated regional institutions, including the East Asia Summit (EAS), ASEAN, and the Asia-Pacific Economic Cooperation (APEC) forum, as foundation for effective regional frameworks to promote peace and security and economic growth, including in the maritime domain, and to ensure that the Asia-Pacific community develops rules-based regional norms which discourage coercion and the use of force;

Whereas the United States welcomes the development of a peaceful and prosperous China, the government of which respects international norms, international laws, international institutions, and international rules; enhances security and peace; and seeks to advance a 'new model' of relations between the United States and China;

Whereas ASEAN plays an important role, in partnership with others in the regional and international community, in addressing maritime security issues in the Asia-Pacific region and into the Indian Ocean, including open access to the maritime domain of Asia;

Whereas ASEAN and China announced on June 30, 2013, that official consultations on a Code of Conduct in the South China Sea will commence at the 6th Senior Officials' Meeting and the 9th Joint Working Group on the Implementation of the Declaration of Conduct of the Parties in the SCS, to be held in China in September 2013; Chinese Foreign Minister Wang

Yi reaffirmed that China was willing to advance talks on a code of conduct as part of a 'continual, gradual and deepening process'; and Secretary of State John F. Kerry, participating in the ASEAN Regional Forum Ministerial Meeting on July 2, 2013, expressed the hope that announcement of official consultations between ASEAN and China would be the beginning of sustained and substantive official engagement between the two on developing the new Code of Conduct; and

Whereas, from June 17-20, 2013, the 10 ASEAN members and their dialogue partners Australia, China, India, Japan, New Zealand, Russia, South Korea, and the United States jointly participated in the First ASEAN Defense Ministers' Meeting Plus Humanitarian Assistance and Disaster Relief (HADR) and Military Medicine (MM) exercise, helping to establish a new pattern of cooperation among the militaries of the Asia-Pacific: Now, therefore, be it

Resolved, That the Senate—

- (1) condemns the use of coercion, threats, or force by naval, maritime security, or fishing vessels and military or civilian aircraft in the South China Sea and the East China Sea to assert disputed maritime or territorial claims or alter the status quo;
- (2) strongly urges that all parties to maritime and territorial disputes in the region exercise self-restraint in the conduct of activities that would undermine stability or complicate or escalate disputes, including refraining from inhabiting presently uninhabited islands, reefs, shoals, and other features and handle their differences in a constructive manner;
- (3) reaffirms the strong support of the United States for the member states of ASEAN and the Government of the People's Republic of China as they seek to develop a code of conduct of parties in the South China Sea, and urges all countries to substantively support ASEAN in its efforts in this regard;
- (4) supports collaborative diplomatic processes by all claimants in the South China Sea for resolving outstanding maritime or territorial disputes, in a manner that maintains peace and security, adheres to international law, and protects unimpeded lawful commerce as well as freedom of navigation and overflight, and including through international arbitration, allowing parties to peacefully settle claims and disputes using universally recognized principles of international law;
- (5) encourages the deepening of efforts by the United States Government to develop partnerships with other countries in the region for maritime domain awareness and capacity building; and
- (6) supports the continuation of operations by the United States Armed Forces in the Western Pacific, including in partnership with the armed forces of other countries in the region, in support of freedom of navigation, the maintenance of peace and stability, and respect for universally recognized principles of international law, including the peaceful resolution of issues of sovereignty and unimpeded lawful commerce.

An August 1, 2013, press report stated:

China said on Thursday [August 1] it had lodged a formal complaint with the United States after the U.S. Senate passed a resolution expressing concern about Chinese actions in the disputed East and South China Seas....

"The above resolution proposed by a minority of senators took heed of neither history nor facts, unjustifiably blaming China and sending the wrong message," China's Foreign Ministry said in a statement.

"China expresses its strong opposition, and has already made stern representations with the U.S. side. We urge the relevant senators to respect the facts and correct their mistakes in order to avoid further complicating the issue and the regional situation," it added. 173

H.R. 1960 (FY2014 National Defense Authorization Act)

Section 1257 of H.R. 1960 as reported by the House Armed Services Committee (H.Rept. 113-102 of June 7, 2013) states:

SEC. 1257. SENSE OF CONGRESS ON MILITARY CAPABILITIES OF THE PEOPLE'S REPUBLIC OF CHINA.

Congress-

- (1) notes the People's Republic of China (PRC) continues to rapidly modernize and expand its military capabilities across the land, sea, air, space, and cyberspace domains;
- (2) is concerned by the rate and scope of PRC military developments, including its military-focused cyber espionage, which indicate a desire to constrain or prevent the peaceful activities of the United States and its allies in the Western Pacific;
- (3) concurs with Admiral Samuel Locklear, commander of U.S. Pacific Command, that 'China's rapid development of advanced military capabilities, combined with its unclear intentions, certainly raises strategic and security concerns for the U.S and the region';
- (4) notes the United States remains committed to a robust forward military-presence in the Asia-Pacific and will continue to vigorously support mutual defense arrangements with treaty allies while also building deeper relationships with other strategic partners in the region; and
- (5) urges the Government of the PRC to work peacefully to resolve existing territorial disputes and to adopt a maritime code of conduct with relevant parties to guide all forms of maritime interaction and communications in the Asia-Pacific.

H.R. 772

H.R. 772 was introduced in the House on February 15, 2013. The text of H.R. 772 as introduced is as follows:

A BILL

To promote peaceful and collaborative resolution of the South China Sea dispute.

Be it enacted by the Senate and House of Representatives of the United States of America in Congress assembled,

_

¹⁷³ Ben Blanchard, "China Condemns U.S. Senate Over Sea Dispute," *Reuters.com*, August 1, 2013.

SECTION 1. FINDINGS.

Congress finds the following:

- (1) The South China Sea contains vital commercial shipping lanes and points of access between the Indian Ocean and Pacific Ocean, providing a maritime lifeline to India, Singapore, Malaysia, Indonesia, the Philippines, Vietnam, Brunei, Taiwan, Japan, and the Korean peninsula.
- (2) China, Vietnam, the Philippines, Taiwan, Malaysia, and Brunei have disputed territorial claims over the Spratly Islands, and China, Taiwan, and Vietnam have disputed territorial claims over the Paracel Islands.
- (3) In 2009, the Government of the People's Republic of China submitted to the United Nations a map with the 9-dotted line (also known as the Cow Tongue line) which raised questions about whether China officially claims most of the 1,423,000 square miles of the South China Sea, more than any other nation involved in these territorial disputes.
- (4) In November 2012, China began to include a map of its territorial claims inside its passports, despite the protests of its neighbors, including Vietnam and the Philippines.
- (5) Although not a party to these disputes, the United States has a national economic and security interest in maintaining peace, stability, and prosperity in East Asia and Southeast Asia, and ensuring that no party threatens or uses force or coercion unilaterally to assert maritime territorial claims in East Asia and Southeast Asia, including in the South China Sea, the East China Sea, or the Yellow Sea.
- (6) The Association of Southeast Asian Nations (ASEAN) has promoted multilateral talks in disputed areas without settling the issue of sovereignty.
- (7) In 2002, ASEAN and China signed a Declaration on the Conduct of Parties in the South China Sea.
- (8) That declaration committed all parties to those territorial disputes to `reaffirm their respect for and commitment to the freedom of navigation in and over flight above the South China Sea as provided for by the universally recognized principles of international law', and to `resolve their territorial and jurisdictional disputes by peaceful means, without resorting to the threat or use of force'.
- (9) In July and November of 2010, the United States and our Republic of Korea allies conducted joint naval exercises in the Yellow Sea in international waters, as well as Republic of Korea territorial waters, in the vicinity of the site of the March 2010 North Korean attack on the South Korean military vessel Cheonan, these exercises drew objections from Beijing over foreign operations in the Yellow Sea.
- (10) In September 2010, tensions were raised in the East China Sea near the Senkaku (Diaoyutai) Islands, a territory under the legal administration of Japan, when a Chinese fishing vessel deliberately rammed Japanese Coast Guard patrol boats.
- (11) On February 25, 2011, a frigate from China's navy fired shots at 3 fishing boats from the Philippines.
- (12) On March 2, 2011, the Government of the Philippines reported that two patrol boats from China attempted to ram one of its surveillance ships.

- (13) On May 26, 2011, a maritime security vessel from China cut the cables of an exploration ship from Vietnam, the Binh Minh, in the South China Sea in waters near Cam Ranh Bay in the exclusive economic zone of Vietnam.
- (14) On May 31, 2011, three Chinese military vessels used guns to threaten the crews of four Vietnamese fishing boats while they were fishing in the waters of the Truong Sa (Spratly) archipelago.
- (15) On June 3, 2011, Vietnam's Foreign Ministry released a statement that 'Vietnam is resolutely opposed to these acts by China that seriously violated the sovereign and jurisdiction rights of Viet Nam to its continental shelf and Exclusive Economic Zone (EEZ)'.
- (16) On June 9, 2011, three vessels from China, including one fishing vessel and two maritime security vessels, ran into and disabled the cables of another exploration ship from Vietnam, the Viking 2, in the exclusive economic zone of Vietnam.
- (17) The actions of the Government of the People's Republic of China in the South China Sea have also affected United States military and maritime vessels and aircraft transiting through international air space and waters, including the collision of a Chinese fighter plane with a United States surveillance plane in 2001, the harassment of the USNS Victorious and the USNS Impeccable in March 2009, and the collision of a Chinese submarine with the sonar cable of the USS John McCain in June 2009.
- (18) On July 23, 2010, former Secretary of State Hillary Rodham Clinton stated at the ASEAN Regional Forum that the United States, like every nation, has a national interest in freedom of navigation, open access to Asia's maritime commons, respect for international law, and unimpeded commerce in the South China Sea.
- (19) On June 23, 2011, the United States stated that it was ready to provide hardware to modernize the military of the Philippines.
- (20) The United States and the Philippines conducted combined naval exercises in the Sulu Sea, near the South China Sea, from June 28 to July 8, 2011.
- (21) On July 22, 2011, an Indian naval vessel, sailing about 45 nautical miles off the coast of Vietnam, was warned by a Chinese naval vessel that it was allegedly violating Chinese territorial waters.
- (22) In June 2012, China's cabinet, the State Council, approved the establishment of the city of Sansha to oversee the areas claimed by China in the South China Sea.
- (23) In July 2012, Chinese military authorities announced that they had established a corresponding Sansha garrison in the new prefecture.
- (24) On June 23, 2012, the China National Offshore Oil Corporation invited bids for oil exploration in areas within 200 nautical miles of the continental shelf and within the exclusive economic zone of Vietnam.
- (25) Since July 2012, Chinese patrol ships have been spotted near the disputed Senkaku (Diaoyutai) Islands in the East China Sea.
- (26) At the July 2012 ASEAN Regional Forum, former Secretary of State Clinton said, 'We believe the nations of the region should work collaboratively and diplomatically to resolve disputes without coercion, without intimidation, without threats, and without the use of force'.

- (27) In November 2012, a regulation was approved by the Hainan People's Congress authorizing Chinese maritime police to 'board, search' and even 'take over' ships determined to be 'illegally entering' South China Sea waters unilaterally claimed by Beijing.
- (28) At a meeting with the Japanese Foreign Minister on January 18, 2013, former Secretary of State Clinton stated that 'although the United States does not take a position on the ultimate sovereignty of the (Senkaku) islands, we acknowledge they are under the administration of Japan', adding that 'We oppose any unilateral actions that would seek to undermine Japanese administration, and we urge all parties to take steps to prevent incidents and manage disagreements through peaceful means'.
- (29) On August 3, 2012, a Department of State spokesperson expressed concern over 'China's upgrading of the administrative level of Sansha City and the establishment of a new military garrison there', expressed encouragement for ASEAN and China 'to make meaningful progress toward finalizing a comprehensive Code of Conduct', and called upon claimants to 'explore every diplomatic or other peaceful avenue for resolution, including the use of arbitration or other international legal mechanisms as needed'.

SEC. 2. SENSE OF CONGRESS.

It is the sense of Congress that, in light of the congressional finding described above, the Secretary of State should—

- (1) reaffirm the strong support of the United States for the peaceful resolution of maritime territorial disputes in the South China Sea, the Taiwan Strait, the East China Sea, and the Yellow Sea and pledge continued efforts to facilitate a collaborative, peaceful process to resolve these disputes;
- (2) condemn the use of threats or force by naval, maritime security, and fishing vessels from China in the South China Sea and the East China Sea as well as the use of force by North Korea in the Yellow Sea that would escalate tensions or result in miscalculations;
- (3) note that overt threats and gun boat diplomacy are not constructive means for settling these outstanding maritime disputes;
- (4) welcome the diplomatic efforts of Association of Southeast Asian Nations (ASEAN) and the United States allies and partners in Japan, the Republic of Korea, Taiwan, the Philippines, and India to amiably and fairly resolve these outstanding disputes; and
- (5) support the continuation of operations by the United States Armed Forces in support of freedom of navigation rights in international waters and air space in the South China Sea, the East China Sea, the Taiwan Strait, and the Yellow Sea.

SEC. 3. REPORT ON THE CODE OF CONDUCT FOR THE SOUTH CHINA SEA.

- (a) Report- Not later than 180 days after the date of the enactment of this Act, the Secretary of State shall submit to the Committee on Foreign Affairs of the House of Representatives and the Committee on Foreign Relations of the Senate a report on the Code of Conduct and other peaceful measures for resolution of the territorial disputes in the South China Sea.
- (b) Form- The report required under subsection (a) shall be submitted in unclassified form, but may contain a classified annex if necessary.

Appendix A. Legislative Activity in 112th Congress

H.R. 4310/S. 3254 (FY2013 National Defense Authorization Act)

Senate

On November 29, 2012, as part of its consideration of the FY2013 National Defense Authorization Act (S. 3254), the Senate agreed by unanimous consent to **S.Amdt. 3275** to S. 3254, which states:

At the end of subtitle D of title XII, add the following:

SEC. 1246. SENSE OF THE SENATE ON THE SITUATION IN THE SENKAKU ISLANDS.

It is the sense of the Senate that—

- (1) the East China Sea is a vital part of the maritime commons of Asia, including critical sea lanes of communication and commerce that benefit all nations of the Asia-Pacific region;
- (2) the peaceful settlement of territorial and jurisdictional disputes in the East China Sea requires the exercise of self-restraint by all parties in the conduct of activities that would complicate or escalate disputes and destabilize the region, and differences should be handled in a constructive manner consistent with universally recognized principles of customary international law;
- (3) while the United States takes no position on the ultimate sovereignty of the Senkaku islands, the United States acknowledges the administration of Japan over the Senkaku Islands;
- (4) The unilateral actions of a third party will not affect the United States' acknowledgement of the administration of Japan over the Senkaku Islands;
- (5) the United States has national interests in freedom of navigation, the maintenance of peace and stability, respect for international law, and unimpeded lawful commerce;
- (6) the United States supports a collaborative diplomatic process by claimants to resolve territorial disputes without coercion, and opposes efforts at coercion, the threat of use of force, or use of force by any claimant in seeking to resolve sovereignty and territorial issues in the East China Sea;
- (7) the United States reaffirms its commitment to the Government of Japan under Article V of the Treaty of Mutual Cooperation and Security that ``[e]ach Party recognizes that an armed attack against either Party in the territories under the administration of Japan would be dangerous to its own peace and safety and declares that it would act to meet the common danger in accordance with its constitutional provisions and processes'.

Conference

Section 1286 of the conference report (H.Rept. 112-705 of December 18, 2012) on H.R. 4310/P.L. 112-239 of January 2, 2013, states:

SEC. 1286. SENSE OF CONGRESS ON THE SITUATION IN THE SENKAKU ISLANDS.

It is the sense of Congress that—

- (1) the East China Sea is a vital part of the maritime commons of Asia, including critical sea lanes of communication and commerce that benefit all nations of the Asia-Pacific region;
- (2) the peaceful settlement of territorial and jurisdictional disputes in the East China Sea requires the exercise of self-restraint by all parties in the conduct of activities that would complicate or escalate disputes and destabilize the region, and differences should be handled in a constructive manner consistent with universally recognized principles of customary international law;
- (3) while the United States takes no position on the ultimate sovereignty of the Senkaku Islands, the United States acknowledges the administration of Japan over the Senkaku Islands:
- (4) the unilateral action of a third party will not affect the United States' acknowledgment of the administration of Japan over the Senkaku Islands;
- (5) the United States has national interests in freedom of navigation, the maintenance of peace and stability, respect for international law, and unimpeded lawful commerce;
- (6) the United States supports a collaborative diplomatic process by claimants to resolve territorial disputes without coercion, and opposes efforts at coercion, the threat of use of force, or use of force by any claimant in seeking to resolve sovereignty and territorial issues in the East China Sea; and
- (7) the United States reaffirms its commitment to the Government of Japan under Article V of the Treaty of Mutual Cooperation and Security that "[e]ach Party recognizes that an armed attack against either Party in the territories under the administration of Japan would be dangerous to its own peace and safety and declares that it would act to meet the common danger in accordance with its constitutional provisions and processes".

S.Res. 524 (Agreed to by the Senate)

This resolution, reaffirming the strong support of the United States for the 2002 declaration of conduct of parties in the South China Sea among the member states of ASEAN and the People's Republic of China, and for other purposes, was introduced on July 23, 2012, and agreed to in Senate without amendment and an amended preamble by unanimous consent on August 2, 2012.

S.Res. 217 (Agreed to by the Senate)

This resolution, calling for a peaceful and multilateral resolution to maritime territorial disputes in Southeast Asia, was introduced on June 27, 2011, and considered, and agreed to without amendment and with a preamble by unanimous consent the same day.

H.R. 6313

This bill to promote peaceful and collaborative resolution of maritime territorial disputes in the South China Sea and its environs and other maritime areas adjacent to the East Asian mainland was introduced on August 2, 2012.

H.Res. 352

This resolution, calling for a peaceful and collaborative resolution of maritime territorial disputes in the South China Sea and its environs and other maritime areas adjacent to the East Asian mainland, was introduced on July 15, 2011.

H.Res. 616

This resolution, expressing the sense of the House of Representatives regarding United States relations with the People's Republic of China, was introduced on April 16, 2012. Paragraph 8 of the resolution "encourage[s] the peaceful resolution of maritime territorial disputes in the South China Sea and East China Sea, and support efforts to facilitate a multilateral, peaceful process to resolve these disputes."

Appendix B. 2002 Declaration on Conduct of Parties in South China Sea

The text of the 2002 Declaration on the Conduct of Parties in the South China Sea is as follows: 174

DECLARATION ON THE CONDUCT OF PARTIES IN THE SOUTH CHINA SEA

The Governments of the Member States of ASEAN and the Government of the People's Republic of China,

REAFFIRMING their determination to consolidate and develop the friendship and cooperation existing between their people and governments with the view to promoting a 21st century-oriented partnership of good neighbourliness and mutual trust;

COGNIZANT of the need to promote a peaceful, friendly and harmonious environment in the South China Sea between ASEAN and China for the enhancement of peace, stability, economic growth and prosperity in the region;

COMMITTED to enhancing the principles and objectives of the 1997 Joint Statement of the Meeting of the Heads of State/Government of the Member States of ASEAN and President of the People's Republic of China;

DESIRING to enhance favourable conditions for a peaceful and durable solution of differences and disputes among countries concerned;

HEREBY DECLARE the following:

- 1. The Parties reaffirm their commitment to the purposes and principles of the Charter of the United Nations, the 1982 UN Convention on the Law of the Sea, the Treaty of Amity and Cooperation in Southeast Asia, the Five Principles of Peaceful Coexistence, and other universally recognized principles of international law which shall serve as the basic norms governing state-to-state relations;
- 2. The Parties are committed to exploring ways for building trust and confidence in accordance with the above-mentioned principles and on the basis of equality and mutual respect;
- 3. The Parties reaffirm their respect for and commitment to the freedom of navigation in and overflight above the South China Sea as provided for by the universally recognized principles of international law, including the 1982 UN Convention on the Law of the Sea;
- 4. The Parties concerned undertake to resolve their territorial and jurisdictional disputes by peaceful means, without resorting to the threat or use of force, through friendly consultations and negotiations by sovereign states directly concerned, in accordance with universally recognized principles of international law, including the 1982 UN Convention on the Law of the Sea;

¹⁷⁴ Text as taken from: http://www.aseansec.org/13163.htm.

5. The Parties undertake to exercise self-restraint in the conduct of activities that would complicate or escalate disputes and affect peace and stability including, among others, refraining from action of inhabiting on the presently uninhabited islands, reefs, shoals, cays, and other features and to handle their differences in a constructive manner.

Pending the peaceful settlement of territorial and jurisdictional disputes, the Parties concerned undertake to intensify efforts to seek ways, in the spirit of cooperation and understanding, to build trust and confidence between and among them, including:

- a. holding dialogues and exchange of views as appropriate between their defense and military officials;
- b. ensuring just and humane treatment of all persons who are either in danger or in distress;
- c. notifying, on a voluntary basis, other Parties concerned of any impending joint/combined military exercise; and
- d. exchanging, on a voluntary basis, relevant information.
- 6. Pending a comprehensive and durable settlement of the disputes, the Parties concerned may explore or undertake cooperative activities. These may include the following:
- a. marine environmental protection;
- b. marine scientific research;
- c. safety of navigation and communication at sea;
- d. search and rescue operation; and
- e. combating transnational crime, including but not limited to trafficking in illicit drugs, piracy and armed robbery at sea, and illegal traffic in arms.

The modalities, scope and locations, in respect of bilateral and multilateral cooperation should be agreed upon by the Parties concerned prior to their actual implementation.

- 7. The Parties concerned stand ready to continue their consultations and dialogues concerning relevant issues, through modalities to be agreed by them, including regular consultations on the observance of this Declaration, for the purpose of promoting good neighbourliness and transparency, establishing harmony, mutual understanding and cooperation, and facilitating peaceful resolution of disputes among them;
- 8. The Parties undertake to respect the provisions of this Declaration and take actions consistent therewith;
- 9. The Parties encourage other countries to respect the principles contained in this Declaration;
- 10. The Parties concerned reaffirm that the adoption of a code of conduct in the South China Sea would further promote peace and stability in the region and agree to work, on the basis of consensus, towards the eventual attainment of this objective.

Done on the Fourth Day of November in the Year Two Thousand and Two in Phnom Penh, the Kingdom of Cambodia.

Appendix C. Whether China Considers Its SCS Territorial Claims to Be a "Core Interest"

According to some press reports, Chinese officials in early 2010 began describing their territorial claims in the South China Sea a "core interest"—a phrase that was interpreted as meaning that, for the Chinese, the issue is comparable in importance to China's interest in Taiwan and Tibet. Whether these reports were accurate—that is, whether Chinese officials in 2010 actually described China's territorial claims in the SCS as a core interest—is a matter of some dispute. Accurate or not, accounts of the reported "core interest" formulation prompted concern among observers.

A July 3, 2010, press report stated:

American and European experts who assembled here [in Stockholm] in early June [2010] for the semi-annual Stockholm China Forum were a bit taken aback when their Chinese colleagues defined the South China Sea as a "core national interest" of the People's Republic [of China]. The Chinese have long used this diplomatic term in discussing Tibet and Taiwan to signify issues that go to the heart of its national sovereignty.

The academics were not speaking out of turn. According to The New York Times, Chinese leaders told visiting Obama administration officials earlier this spring that Beijing would not tolerate interference in the South China Sea, a vast expanse that is a major maritime transit area, because the entire region was a "core interest" of their nation. ¹⁷⁵

Later in 2010, it was reported that China appeared to have backed away from this claim. An October 13, 2010, press report states:

A senior U.S. defense official said the Chinese, at least in some recent meetings, appeared to have "backed away" from characterizing the South China Sea as a "core" interest and may be seeking to find "other ways to articulate their approach" to the disputed waters. The official said it is "probably fair to conclude that there is some internal debate in Beijing about exactly how they approach this set of issues."...

Earlier this year, Beijing had characterized the South China Sea as one of its "core national interest"—on a par with Tibet and Taiwan—meaning it saw no room for compromise, though some officials have questioned whether that was a formal position....

The U.S. officials provided few details about how they reached their conclusion that the Chinese leadership may be rethinking how to address South China Sea disputes. ¹⁷⁶

An October 23, 2010, press report states:

The Chinese government has effectively backed away from a new state policy which it had conveyed to the United States and considers the South China Sea as part of its "core

_

¹⁷⁵ Bruce Stokes, "China's New Red Line At Sea," *National Journal*, July 3, 2010.

¹⁷⁶ Adam Entous, "In Asia, Tone Lightens On Sea Disputes," *Wall Street Journal*, October 13, 2010: 15. See also Thom Shanker, "U.S. And China Soften Tone Over Disputed Seas," *New York Times*, October 13, 2010; Paul Richter, "China Seeks To Ease Tensions," *Los Angeles Times*, October 13, 2010: 4.

interests" that concern China's sovereignty and territorial integrity, sources close to the matter said Friday [October 22].

Beijing informed Washington in March that it sees the South China Sea as a core interest, along with Taiwan and Tibet. But in recent meetings, Chinese officials have been refuting such claims, the sources said.

The apparent change in China's policy comes in the wake of growing wariness among Southeast Asian nations, as well as other players such as the United States, about China's arrogance amid its increasing military presence in the South China Sea.

China's "core interest" policy has drawn protests from the United States and member nations of the Association of Southeast Asian Nations, some that have territorial disputes with Beijing in the South China Sea.

The sources said, though, that China may no longer use the term "core interest," but it remains unclear if China will ease its hard-line stance on protecting its maritime interests, which also includes the East China Sea....

According to the sources, China first informed the United States about this policy when U.S. Deputy Secretary of State Jim Steinberg and his delegation visited China in March. In May, Chinese State Councilor Dai Bingguo officially conveyed China's stance to U.S. Secretary of State Hillary Clinton during the countries' strategic and economic dialogue in Beijing, the sources said.

But the Chinese officials have told U.S. officials lately that they did not say the South China Sea was a "core interest," the sources said. During their Oct. 11 meeting in Hanoi, Chinese Defense Minister Liang Guanglie did not even mention the matter to U.S. Defense Secretary Robert Gates.

A senior Pentagon official said China's move to back down from its earlier strategy on the South China Sea was likely influenced by discussions within China. Beijing's shift in its policy is believed to be out of consideration to the United States, with some Chinese officials arguing that a continued hard-line stance on China's part will limit the flexibility of the emerging economy's diplomatic strategies.¹⁷⁷

Another set of observers states:

In early 2010, speculation arose that China had defined the South China Sea disputes as one of its "core interests", a term traditionally reserved for matters of national sovereignty such as Taiwan, Tibet and Xinjiang, where China is unwilling to compromise its position and would resort to force, if necessary. Reports first suggested that Chinese officials used this expression during a private meeting with U.S. officials in March 2010, and then cited U.S. Secretary of State Hillary Clinton as claiming that the senior Chinese leader responsible for foreign policy repeated this declaration in May 2010. However, another senior U.S. official has since asserted that the term "national priority" rather than "core interest" was used. Chinese researchers almost unanimously agree that the government has not made any conscious policy decision to rank the South China Sea as a core interest at the same level as an issue such as Taiwan. However, the mere speculation coupled with Beijing's refusal to

¹⁷⁷ "China Retracts Policy on S. China Sea, Tells U.S.," *The Mainichi Daily News*, October 23, 2010. See also Edward Wong, "China Hedges Over Whether South China Sea Is a 'Core Interest' Worth War," *New York Times*, March 30, 2011.

publicly refute these rumours further increased the already growing concerns among ASEAN countries that China was becoming more assertive regarding this issue. ¹⁷⁸

DOD stated in 2013 that

Senior Chinese officials have identified protecting China's sovereignty and territorial integrity as a "core interest" and all officials repeatedly state China's opposition to and willingness to respond to actions it perceives as challenging this core interest. In 2012, this was demonstrated by Chinese actions at Scarborough Reef in the South China Sea and the Senkaku Islands in the East China Sea. ¹⁷⁹

A May 4, 2013, press report stated:

While North Korea has garnered attention as Asia's top hotspot, experts worry that the real problem is between Beijing and Tokyo over the Japanese-controlled Senkaku Islands, which China calls the Diaoyu Islands.

Over the past month, rhetoric has soared between new nationalistic leaders in China and Japan as each deploys hardware to the region.

China's increased ship and air patrols to the islands have prompted an unprecedented response from Japan: Keep out or we will use force to keep you out. Japanese Defense Minister Itsunori Onodera said, "Japan is determined to protect its land, water and air."

And to help its key ally, America's top military leaders have told Beijing that if the shooting starts, Washington is treaty- and duty-bound to back Tokyo.

That, in turn, has prompted China to declare the islands a "core interest" in a bid to force Tokyo and Washington to back down, a move that's unlikely to work....

US Defense Secretary Chuck Hagel's reaffirmation of US sup-port for Japan came last week after Chinese Foreign Ministry spokeswoman Hua Chunying told a Japanese reporter April 26 that the "Diaoyu Islands are about sovereignty and territorial integrity. Of course, it's China's core interest."

The "core interest" declaration rattled Tokyo and Washington. The phrase is usually reserved for sensitive Chinese territorial concerns. In March 2010, Chinese officials began declaring the South China Sea as a "core interest" on par with its claims over Taiwan, Tibet and Xinjiang.

Hua's statement was deleted from the official transcript issued by China's Foreign Ministry.

"It is on the tape," said Bonnie Glaser, senior adviser for Asia at the Center for Strategic and International Studies. "However, when the transcript was issued, that sentence was deleted. The transcript remains the official account. Obviously, someone believed it should not have been said."

¹⁷⁸ International Crisis Group, *Stirring Up the South China Sea ([Part] I)*, Asia Report Number 223, April 23, 2012, p. 4

¹⁷⁹ Department of Defense, Annual Report to Congress [on] Military and Security Developments Involving the People's Republic of China 2013, p. 3.

"China is cautious in using the term 'core interest,' " said Su Xiaohui, strategic studies research fellow, China Institute of Inter-national Peace, Beijing. "The reason is that when we define something as a 'core interest,' it means that it is not negotiable and China will defend it with all our might."

A Chinese Foreign Ministry source echoed Su's comments by saying Hua's comments were a "signal to the world that the Chinese government attaches more importance to this sovereignty issue and is willing to defend its sovereignty. Whatever it takes."...

Hua's statement was both "surprising" and "expected," said Jingdong Yuan, a China security specialist at the Centre for International Security Studies, University of Sydney. There is a possibility China has a new policy regarding territorial disputes.

"China would keep the status quo if one challenges it; otherwise, it will now seek to set a new benchmark or redefine the status quo, as it has been doing with regard to Senkaku," Jingdong said....

Zhuang Jianzhong, vice director of the Center for National Strategy Studies, Shanghai Jiao Tong University, had a different take on the Hua comment. Zhuang said the Diaoyu Islands dispute is different from Taiwan, Tibet and Xinjiang.

"Though it touches upon sovereignty and territorial disputes, the importance of this issue in the sense of a core interest is less than the previous ones," he said. China is willing to discuss the island dispute with Japan, whereas there is no room for negotiation on the "other three." 180

Another observer stated:

China defines a "core interest" as one that is so crucial it would use military force to defend it.

In the past, when China was much weaker, it carefully restricted use of this redline phrase to Taiwan, which Beijing views as a rebel province under its sovereignty.

Five years ago, in the midst of violent unrest in Tibet and Xinjiang, China extended the "core interest" category to include both special autonomous regions.

None of this posed insuperable problems for China's relations with the US and most other countries because they recognised China's sovereignty over Taiwan, Tibet and Xinjiang.

The real trouble started in March 2010, when Mr Steinberg and another senior US official visiting Beijing were given a lengthy presentation by a vice-foreign minister on China's rights in the South China Sea, highlighting them as a national priority though not as a "core interest" as later reported in the media.

Since then, China's increasingly assertive enforcement of its claims to sovereignty and other forms of jurisdiction over about 80 per cent of the semi-enclosed South China Sea in the maritime heart of Southeast Asia – despite opposition from other claimants, including Vietnam and the Philippines, a US ally – strongly suggests that Beijing regards securing the area as another core interest.

¹⁸⁰ Wendell Minnick, "China-Japan Island Dispute Could Become Flashpoint," *DefenseNews.com*, May 4, 2013.

Then late last month, top Chinese military officials informed General Martin Dempsey, the Chairman of the US Joint Chiefs of Staff, who was visiting China, that Beijing's claim to the disputed Senkaku islands and surrounding parts of the East China Sea was also a core interest, even though the area is claimed and administered by Japan, America's key ally in Asia.

The next day, when asked about this, a foreign ministry spokesman at a Chinese-language briefing replied that the disputed zone, which Beijing calls the Diaoyu islands, involved China's "sovereignty and territorial integrity. Of course, it's China's core interest".

However, the official transcript of the briefing, issued later in English, rephrased the reply to make it less explicit, suggesting that some Chinese military authorities take a harder nationalist line than some civilian officials.

The transcript posted on the Chinese foreign ministry website said that "China firmly safeguards its core national interests, including national sovereignty, national security and territorial integrity. The Diaoyu islands issue concerns China's territorial sovereignty". ¹⁸¹

_

¹⁸¹ Michael Richardson, "China's Changing Core Interests," Singapore Straits Times, June 3, 2013: 19.

Appendix D. Excerpts from 2012 Hearings on UNCLOS

During the 112th Congress, the Senate Foreign Relations Committee held hearings on the question of whether the United States should become a party to the treaty on May 23, June 14, and June 28, 2012. Below are some excerpts from the prepared statements for those hearings.

May 23, 2012, Hearing

Witnesses at this hearing included Secretary of State Hillary Clinton, Secretary of Defense Leon Panetta, and Chairman of the Joint Chiefs of Staff Martin Dempsey.

Secretary Clinton stated the following as part of her prepared statement:

As the world's foremost maritime power, the United States benefits from the Convention's favorable freedom of navigation provisions. These are the provisions that enable our vessels to transit the maritime domain—including the high seas, international straits, and the exclusive economic zones and territorial seas of other countries....

[T]he Convention secures the rights we need for U.S. military ships, and the commercial ships that support our forces, to meet national security requirements in four major ways:

- by limiting coastal States' territorial seas to 12 nautical miles;
- by affording our military and commercial vessels and aircraft necessary passage rights, not requiring permission, through other countries' territorial seas and archipelagoes, as well as through straits used for international navigation (such as the critical right of submarines to transit submerged through such straits);
- by setting forth maximum navigational rights and freedoms for our vessels and aircraft in the exclusive economic zones of other countries and in the high seas; and
- by affirming the authority of U.S. warships and government ships to board stateless
 vessels on the high seas, which is vital to our maritime security, counter-narcotic, and
 counter-proliferation efforts and operations, including the Proliferation Security
 Initiative.

As a non-party to the Convention, the United States must rely on customary international law as a legal basis for invoking and enforcing these norms. But it is risky to assume that customary law will preserve these norms forever. There are increasing pressures from some coastal States to augment their control over the activities of other nation's vessels off their coasts in a manner that would alter the balance of interests struck in the Convention.

Joining the Convention would secure our navigational rights and our ability to challenge other countries' behavior on the firmest and most persuasive legal footing, including in critical areas such as the South China Sea and the Arctic. Only as a Party to the Convention

can the United States best protect the navigational freedoms enshrined in the Convention and exert the level of influence that reflects our status as the world's foremost maritime power. ¹⁸²

Secretary Panetta stated the following as part of his prepared statement:

The Law of the Sea Convention is the bedrock legal instrument underpinning public order across the maritime domain. We are the only permanent member of the U.N. Security Council that is not a party to it. This puts us at a distinct disadvantage when it comes to disputes over maritime rights and responsibilities with the 162 parties to the Convention, several of which are rising powers.

The basic idea of the Convention is to establish some basic rules of the road—to define what can be done, where, in the world's oceans. More precisely, it provides for:

- The legal divisions of maritime space and accompanying rights of innocent passage through territorial waters;
- Transit passage through vital international straits;
- High seas freedoms of navigation, and over-flight, and other internationally lawful uses
 of the sea related to those freedoms in the exclusive economic zone, and beyond; and
- Sovereign immunity to warships, naval auxiliaries and other government vessels and aircraft.

In other words, it reflects what has been the longstanding practice of our military and gives the United States the international foundation to promote, project and protect its global role as the world's leading maritime power....

If we are not at the table, then who will defend our interests? Who will lead the discussion to influence the further development and interpretation of the Law of the Sea? It is only by being there to protect our rights that we would ensure that our sovereignty is not whittled away by the excessive claims and erroneous interpretations of others. It would give us the power and credibility to support and promote the peaceful resolution of disputes within a rules-based order.

... by joining the Convention, we can secure our navigational freedoms and global access for military and commercial ships, aircraft, and undersea fiber optic cables. As it currently stands, we are forced to assert our rights to freedom of navigation through customary international law, which can change to our detriment. Treaty law remains the firmest legal foundation upon which to base our global presence, on, above, and below the seas. By joining the Convention, we would help lock in rules favorable to freedom of navigation and our global mobility....

... our new defense strategy emphasizes the strategically vital arc extending from the Western Pacific and East Asia into the Indian Ocean region and South Asia. Becoming a party to the Convention would strengthen our position in this key area. For example, numerous countries sit astride critical trade and supply routes and propose restrictions on access for military

¹⁸² Written Testimony of Hillary Rodham Clinton, Secretary, U.S. Department of State, Before the Senate Foreign Relations Committee on May 23, 2012, [hearing on] Accession to the 1982 Law of the Sea Convention and Ratification of the 1994 Agreement Amending Party XI of the Law of the Sea Convention [Senate Treaty Document 103-39], pp. 1-3, 7-8.

vessels in the Indian Ocean, Persian Gulf, and the South China Sea. The United States has long declared our interests and respect for international law, freedom of navigation, and peaceful resolution of disputes. We have demonstrated our commitment to those interests through our consistent presence and engagement in these critical maritime regions.

By not acceding to the Convention, we give up the strongest legal footing for our actions. We undercut our credibility in a number of Asia-focused multilateral venues—just as we're pushing for a rules-based order in the region and the peaceful resolution of maritime and territorial disputes in the South China Sea and elsewhere. How can we argue that other nations must abide by international rules when we haven't joined the treaty that codifies those rules?...

... there are some who claim that accession to the Convention will restrict our military's operations and activities, or limit our ability to collect intelligence in territorial seas. Quite simply, they are wrong. The Convention in no way harms our intelligence collection activities or constrains our military operations. On the contrary, U.S. accession to the Convention secures our freedom of navigation and over-flight rights as bedrock treaty law. 183

General Dempsey stated as part of his prepared statement that

joining the Convention would give our day-to-day maritime operations a firmer, codified legal foundation. It would enable and strengthen our military efforts, not limit them.

We currently rely on customary international law and physical presence to secure global freedom of access. But there is risk in this approach. Tradition is a shaky basis upon which to rest our national security and the protection of our forces. Customs can be disputed, and they can change.

Joining the Convention would provide legal certainty to our navigational freedoms and legitimacy to our maritime operations that customary law simply cannot. It would affirm critical navigational freedoms and reinforce the sovereign immunity of our warships as they conduct these operations. These include the right of transit through international straits, the right to exercise high seas freedoms in foreign exclusive economic zones, and the right of innocent passage through foreign territorial seas. The Convention would also provide a stronger legal basis for some important activities such as stopping and boarding stateless vessels—ships often used by pirates, traffickers, and terrorists.

Second, joining the Convention would provide a consistent and effective legal framework for opposing challenges to the rules-based international order in the maritime domain. Around the globe we are witnessing nations expanding their naval capabilities. We are also seeing countries expand their maritime claims—in the direction of restricting movement on the oceans. Illegitimate expansionism could become particularly problematic in the Pacific and the Arctic, two regions whose importance to our security and our economic prosperity will only increase over the next several decades. The Convention would provide us an important tool to help stave off jurisdictional creep in these areas and to resolve future conflicts peacefully and with less risk of escalation.

Last, being a member of the Convention would better allow the United States to exercise global security leadership—a critical component of our global strategy. Our absence from the

¹⁸³ Secretary of Defense Leon E. Panetta, Law of the Sea Convention—Submitted Statement, Senate Foreign Relations Committee, Wednesday, May 23, 2012, pp. 1-3.

Convention separates us from our partners and allies. It places us in the company of those who disdain the rule of international law....

The global security environment is changing. The Pacific and the Arctic are becoming increasingly important. And some nations appear increasingly willing to assert themselves and to push the boundaries of custom and tradition in a negative direction. 184

June 14, 2012, 10:00 a.m., Hearing

Witnesses at this hearing included Admiral James A. Winnefeld, Jr., the Vice Chairman of the Joint Chiefs of Staff; Admiral Jonathan W. Greenert, the Chief of Naval Operations; Admiral Robert J. Papp, Jr., the Commandant of the U.S. Coast Guard; General William M. Fraser, III, the Commander of U.S. Transportation Command; General Charles H. Jacoby, Jr., the Commander of U.S. Northern Command; and Admiral Samuel J. Locklear, III, Commander of U.S. Pacific Command.

Admiral Winnefeld stated the following as part of his prepared statement:

Still others say [joining the convention] means our naval activities will be restricted in or beyond areas in which we now operate. This is false as well. In fact, if we do not join the Convention, we are more at risk than ever of nations attempting to impose such limitations under evolving interpretations of customary international law.

Customary international law is not static and joining the Convention will protect us from persistent attempts to erode the protection of customary international law, as a number of states, including those with growing economic and military power, advance national laws that attempt to restrict our maritime activities, particularly within the bounds of their Exclusive Economic Zones. This is contrary to the Convention, but is a trend that is real and pressing and that could place your Navy at an enormous legal disadvantage. Joining will allow us to go on the offensive against such self-serving "lawfare" activity that runs counter to our vital interests. Nations that would challenge us in the maritime domain are delighted that we have not joined....

Joining will also give us stronger standing to advance treaty arguments in support of partners who are being intimidated over disputes that should be resolved peacefully and voluntarily under the Convention. Candidly, I find it awkward to suggest that other nations should follow rules that we haven't even formally agreed to ourselves. 185

Admiral Greenert stated the following as part of his prepared statement:

As the world's preeminent maritime power, the United States will benefit from the support LOSC provides to our operations. Our ability to deter aggression, contain conflict, and fight and win our nation's wars depends upon our ability to freely navigate the world's oceans. The rules inherent in LOSC support worldwide access for military and commercial ships and aircraft without requiring permission of other countries, such as in the archipelagic waters of countries like Indonesia.... The Convention... establishes broad navigational rights and

¹⁸⁴ Statement of General Martin E. Dempsey, USA, Chairman, Joint Chiefs of Staff, Before the Senate Committee on Foreign Relations [hearing on] Law of the Sea, 23 May 2012, pp. 3-5.

¹⁸⁵ Admiral James A. Winnefeld, Jr., Vice Chairman of the Joint Chiefs of Staff, Written Statement to Senate Foreign Relations Committee, 14 June, 2012, p. 2.

freedoms for our ships and aircraft in the exclusive economic zones of other nations and on the high seas; and reinforces the sovereign status of our vessels....

[The convention] defines the extent of control nations can legally assert at sea and prescribes procedures to counter excessive maritime claims. Acceding to LOSC [Law of the Sea Convention] will increase our credibility in invoking and enforcing the treaty's provisions and maximize our influence in the interpretation and application of the law of the sea. Recent interference with our operations in the Western Pacific and rhetoric by Iran to close the Strait of Hormuz underscore the need to use the Convention to clearly identify and respond to violations of international law that seek to constrain access to international waters....

Our absence [of membership from the convention] could provide an excuse for nations to selectively choose among Convention provisions or abandon it altogether, thereby eroding the navigational freedoms we enjoy today....

As a party to LOSC, we will be in a better position to counter the efforts of nations to restrict freedom of the seas. The United States should not rely on customs and traditions for the legal basis of our military and commercial activity when we can instead use this Convention. ¹⁸⁶

General Fraser stated the following as part of his prepared statement:

Currently, the United States relies upon customary international law as the primary legal basis to secure global freedom of access. However, as emerging powers around the world grow and modernize, states may seek to redefine or reinterpret customary international law in ways that directly conflict with our interests, including freedom of navigation and overflight, potentially challenging our global mobility needs. This Convention represents the best guarantee against erosion of essential navigation and overflight freedoms that we take for granted through reliance on customary international law. Accession will give the United States leverage to counter efforts by other nations seeking to reshape current internationally accepted rules we depend on for transporting cargo and passengers....

The Convention would also support freedom of navigation and overflight in emerging areas of strategic importance including the South China Sea and the Arctic. The defense strategy requires continued and future access to navigational routes throughout Asia, particularly in the South China Sea, in order to sustain our forces in that region.... We need U.S. leadership as a party to the Convention to influence and lead this discussion. In both regions, the Convention will help defend our rights to transport cargo and personnel against nations attempting to assert extended territorial claims. 187

Admiral Locklear stated the following as part of his prepared statement:

Most important to me as the Commander of U.S. Pacific Command are the protections contained in the Convention for our navigational rights and freedoms, over-flight rights and freedoms, military activities, and our rights to transit international straits and choke points without impediment. With more than half the world's ocean area within my AOR, forces assigned to me rely on these basic rights, freedoms, and uses daily to accomplish their mission. All of the foregoing rights and freedoms are specifically protected by the Convention.

¹⁸⁶ Statement of Admiral Jonathan Greenert, Chief of Naval Operations, Before the Senaye Committee on Foreign Relations [hearing] on Law of the Sea Convention, 14 June 2012, pp. 2-3.

¹⁸⁷ Statement of General William M. Fraser III, USAF, Commander, United States Transportation Command, Before the Senate Foreign Relations Committee [hearing on] Law of The Sea Convention, June 14, 2012, pp. 2-4.

As we look into the future, our status as a non-party will increasingly disadvantage the United States. Presently, the United States is forced to rely on customary international law as the basis for asserting our rights and freedoms in the maritime domain. In situations where coastal states assert maritime claims that exceed the rights afforded to them by the Convention, USPACOM challenges such claims through a variety of means including the U.S. Freedom of Navigation program, military-to-military communications, and diplomatic protests issued through the State Department. When challenging such excessive claims through military-to-military or diplomatic exchanges, the United States typically cites customary international law and the relevant provisions of the Convention. Unfortunately, because we are not a party to the Convention, our challenges are less credible than they would otherwise be. Other States are less persuaded to accept our demand that they comply with the rules set forth in the Convention, given that we have not joined the Convention ourselves.

In addition, as you know, customary international law depends in part on State practice and is subject to change over time. This is less so in the case of treaty or convention-based international law, which comes from written and agreed upon terms and conditions that are contained in such treaties or conventions. Ironically, by not being a party to the Convention and relying on customary international law, our rights within the maritime domain are less well defined than the rights enjoyed by virtually all of the other nations within the PACOM AOR, and around the world with over 160 Nations as parties. Moreover, by remaining outside the Convention, we leave ourselves potentially in a situation where other nations feel they can ignore the Convention's provisions when dealing with the United States, in favor of what they may view as less clear and more subjective obligations that may exist in customary international law.

As the Asia Pacific region continues to rise, competing claims and counter claims in the maritime domain are becoming more prominent. Nowhere is this more prevalent than in the South China Sea. Numerous claimants have asserted broad territorial and sovereignty rights over land features, sea space, and resources in the area. The United States has consistently encouraged all parties to resolve their disputes peacefully through a rules-based approach. The Convention is an important component of this rules-based approach and encourages the peaceful resolution of maritime disputes. Here again though, the effectiveness of the U.S. message is somewhat less credible than it might otherwise be, due to the fact that we are not a party to the Convention.

Some States in the USPACOM AOR have adopted deliberate strategies vis-à-vis the United States to try to manipulate international law to achieve desired ends. Such strategies are infinitely more achievable when working within the customary international law realm, versus the realm of treaty-based law. By joining the Convention, we greatly reduce this interpretive maneuver space of others and we place ourselves in a much stronger position to demand adherence by others to the rules contained in the Convention – rules that we have been following, protecting and promoting from the outside for many decades.

Additionally, while convention or treaty-based international law is less subject to change and interpretation, it is not immune from change. Parties can collectively agree to change the rule-set in a treaty or adopt particular interpretations of its provisions, in accordance with the terms of the treaty. Given that over 160 nations are currently parties to the Convention, if the rule-set were to change, we might no longer be able to argue that the existing, favorable set of rules under the Convention reflects customary international law. We would be forced to either accept the new rule-set or act as a persistent objector, either of which would come with its own risks. Moreover, our continued status as a non-party allows States an enhanced ability to co-opt the existing text of the Convention and attempt to re-interpret its rules contrary to the original intent that we and other maritime powers helped to negotiate. It would be much more beneficial for the United States to lead the international community in

this crucial area of international law from within the Convention, rather than from the outside. 188

June 14, 2012, 2:30 p.m., Hearing

Witnesses at this hearing included the Honorable Donald Rumsfeld, former U.S. Secretary of Defense, the Rumsfeld Foundation; the Honorable John Negroponte, former U.S. Deputy Secretary of State; the Honorable John B. Bellinger, III, former Legal Adviser, U.S. Department of State, Arnold & Porter LLP; and Mr. Steven Groves, Bernard and Barbara Lomas Fellow, The Heritage Foundation.

Former Secretary Rumsfeld stated the following as part of his prepared statement:

The most persuasive argument for the Law of the Sea Treaty is the U.S. Navy's desire to shore up international navigation rights. It is true that the Treaty might produce some benefits, clarifying some principles and perhaps making it easier to resolve certain disputes. But our Navy has done quite well without this treaty for the past two hundred years, relying often on centuries-old, well-established customary international law to assert navigational rights. Ultimately, it is our naval power that protects international freedom of navigation. The Law of the Sea Treaty would not make a large enough additional contribution to counterbalance the problems it would create. 189

Former Secretary Negroponte stated the following as part of his prepared statement:

Third, and especially acute as it relates to current tensions in the Persian Gulf or naval mobility in the Pacific, the United States today forfeits legal authority to other states, some of them less than friendly to US interests, that seek to restrict rights enshrined in the Law of the Sea central to American national security strategy, such as the freedom of navigation.

Relatedly, the United States also puts its sailors in unneeded jeopardy when carrying out the Freedom of Navigation (FON) program to contest Law of the Sea abuses.

Fourth, the Unites States is limited in its leadership ability to act within the convention to help mitigate maritime disputes between strategic allies, such as Japan and Korea, and in strategically important regions, such as the Gulf of Aden or the South China Sea. 190

John Bellinger III stated the following as part of his prepared statement:

Today, I would like to explain why the [George W.] Bush Administration decided, after a careful review, to support the Law of the Sea Convention....

First and foremost, the Bush Administration concluded that the Convention was beneficial to the United States military, especially during a time of armed conflict, because it provided clear treaty-based navigational rights for our Navy, Coast Guard, and aircraft. This was

¹⁸⁸ Statement of Admiral Samuel J. Locklear, III, U.S. Navy, Commander, U.S. Pacific Command, Before the Committee on Foreign Relations, United States Senate, June 14, 2012, pp. 3-5.

¹⁸⁹ Senate Foreign Relations Committee, Prepared Testimony by Former Secretary of Defense Donald Rumsfeld, Embargoed Until June 14, 2012, p. 3.

¹⁹⁰ Statement of Ambassador John Negroponte, Before the Foreign Relations Committee, US Senate, Washington, DC, June 14, 2012, p. 2.

especially important for the Bush Administration as we asked our military to take on numerous new missions after the 9-11 attacks during the Global War on Terrorism; several countries had challenged U.S. military activities in their territorial waters, and the Administration concluded that it was vital to have a treaty-based legal right to support our freedom of movement and activities....

Some have suggested that it is not necessary for the United States to join the Convention in order to enjoy its benefits because the main provisions of the treaty are now accepted as "customary international law." According to this argument, the United States can enjoy international freedom of navigation and exploit the resources on the U.S. extended continental shelf and on the deep seabed, without having to assume any obligations ourselves under the treaty, because these provisions have become accepted as customary international law.

Reliance on customary international law to protect U.S. interests is insufficient for many reasons:...

Fourth, relying on customary international law does not guarantee that even the benefits we do currently enjoy are secure over the long term. Customary international law is not the most solid basis upon which to protect and assert U.S. navigational and economic rights. It is not universally accepted and may change over time based on State practice. We therefore cannot assume that customary law will always continue to mirror the Convention, and we need to lock in the Convention's rights as a matter of treaty law. Indeed, it is surprising that opponents of the Convention who are usually critical of the haziness and unpredictability of "customary international law" should urge the U.S. military and U.S. businesses to rely on it to protect their essential interests. ¹⁹¹

Steven Groves stated the following as part of his prepared statement:

In 1993, the Department of Defense issued an Ocean Policy Review Paper on "the currency and adequacy of U.S. oceans policy, from the strategic standpoint, to support the national defense strategy." The paper concluded that U.S. national security interests in the oceans have been protected even though the U.S. is not party to UNCLOS:

U.S. security interests in the oceans have been adequately protected to date by current U.S. ocean policy and implementing strategy. U.S. reliance on arguments that customary international law, as articulated in the non-deep seabed mining provisions of the 1982 Law of the Sea Convention, and as supplemented by diplomatic protests and assertion of rights under the Freedom of Navigation Program, have served so far to preserve fundamental freedoms of navigation and overflight with acceptable risk, cost and effort.

Almost 20 years later, there is no evidence that suggests a change in circumstances such that U.S. accession to UNCLOS has become essential to the successful execution of the U.S. Navy's global mission.

Throughout its history, the United States has successfully protected its maritime interests despite not being an UNCLOS member. The reason is simple; Enjoyment of the convention's navigational provisions is not restricted to UNCLOS members. Those provisions represent widely accepted customary international law, some of which has been

¹⁹¹ Testimony of John B. Bellinger III, Partner, Arnold & Porter LLP, United States Senate Committee on Foreign Relations, June 14, 2012, pp. 2-3, 6-8.

recognized as such for centuries. UNCLOS members and nonmembers alike are bound by the convention's navigational provisions.

The body of international law known as the "law of the sea" was not invented in 1982 when UNCLOS was adopted, but rather "has its origins in the customary practice of nations spanning several centuries." It developed as customary international law, which is "that body of rules that nations consider binding in their relations with one another. It derives from the practice of nations in the international arena and from their international agreements." Although not a party to UNCLOS, the United States is bound by and acts in accordance with the customary international law of the sea and considers the UNCLOS navigational provisions as reflecting international law.

Most of the UNCLOS navigational provisions have long been recognized as customary international law. The convention's articles on navigation on the high seas (Articles 86–115, generally) and passage through territorial waters (Articles 2–32, generally) were copied almost verbatim from the Convention on the High Seas and the Convention on the Territorial Sea and the Contiguous Zone, both of which were adopted in 1958. The United States is party to both conventions, which are considered to be codifications of widely accepted customary international law.

Similar to other multilateral conventions, such as the Vienna Convention on Diplomatic Relations, UNCLOS is said to "have codified settled customary international law or to have 'crystallized' emerging customary international law." UNCLOS codified customary law relating to navigation on the high seas and through territorial waters and "crystallized" emerging customary law, such as the concepts of "transit passage" through international straits and "archipelagic sea-lanes passage." As summarized by Defense Department official John McNeill in 1994, UNCLOS "contains a comprehensive codification of long-recognized tenets of customary international law which reflect a fair balance of traditional ocean uses." In short, the convention's navigational provisions have attained such a status that all nations—UNCLOS members and nonmembers alike—are expected to adhere to them.

One way to determine the extent to which UNCLOS's navigational provisions have achieved the status of binding international law is to study the behavior of nations. Behavior in conformity with the convention—known as "state practice"—is additional evidence that its navigational provisions reflect international law. Indications that a state is acting in conformity with international law may be found in states' "legislation, the decisions of their courts, and the statements of their official government and diplomatic representatives." A nation's inaction regarding a particular navigational provision may also be viewed as state practice because it can be deemed to be acquiescence.

The consistent practice of states—maritime states, coastal states, UNCLOS members, and nonmembers—indicates that the UNCLOS navigational provisions are almost universally accepted law. *The Restatement of the Law, Third, of the Foreign Relations Law of the United States notes:*

[B]y express or tacit agreement accompanied by consistent practice, the United States, and states generally, have accepted the substantive provisions of the Convention, other than those addressing deep sea-bed mining, as statements of customary law binding upon them apart from the Convention.

This has long been the U.S. position. Since the Reagan Administration, the official U.S. policy has been that the UNCLOS provisions on the traditional uses of the oceans, including the provisions on navigation and overflight, confirm international law and practice. Specifically, in March 1983, President Ronald Reagan announced the U.S. oceans policy in light of his decision not to sign UNCLOS. Reagan announced that "the United States is

prepared to accept and act in accordance with the balance of interests relating to traditional uses of the oceans—such as navigation and overflight" and "will recognize the rights of other states in the waters off their coasts, as reflected in the Convention, so long as the rights and freedoms of the United States and others under international law are recognized by such coastal states."

Reagan's 1983 oceans policy statement confirmed what was already widely recognized: that the navigational provisions of UNCLOS generally reflect customary international law and as such must be respected by all nations.

Yet proponents of U.S. accession to UNCLOS maintain that the United States cannot fully benefit from these navigational rights unless it is a party to the convention, which "provides" and "preserves" these rights. This is simply incorrect. The United States enjoys the same navigational rights as UNCLOS parties enjoy.

At the December 1982 final plenary meeting of the Third United Nations Conference on the Law of the Sea, some nations took the opposite position, contending that any nation that chose not to join the convention would forgo all of these rights. On March 8, 1983, the United States, exercising its right to reply, expressly rejected that position:

Some speakers discussed the legal question of the rights and duties of States which do not become party to the Convention adopted by the Conference. Some of these speakers alleged that such States must either accept the provisions of the Convention as a "package deal" or forgo all of the rights referred to in the Convention. This supposed election is without foundation or precedent in international law. It is a basic principle of law that parties may not, by agreement among themselves, impair the rights of third parties or their obligations to third parties. Neither the Conference nor the States indicating an intention to become parties to the Convention have been granted global legislative power....

The United States will continue to exercise its rights and fulfil its duties in a manner consistent with international law, including those aspects of the Convention which either codify customary international law or refine and elaborate concepts which represent an accommodation of the interests of all States and form part of international law.

In sum, it is not essential or even necessary for the United States to accede to UNCLOS to benefit from the certainty and stability provided by its navigational provisions. Those provisions either codify customary international law that existed well before the convention was adopted in 1982 or "refine and elaborate" navigational rights that are now almost universally accepted as binding international law....

One prominent proponent of U.S. accession to UNCLOS recently stated that opposition to the convention was not based on "facts" or "evidence" but rather on "ideology and mythology." The facts and evidence, however, are as follows:...

- For more than 200 years before UNCLOS was adopted in 1982 and for 30 years since then, the U.S. Navy has successfully protected U.S. maritime interests regardless of the fact that the U.S. has not joined the convention;
- The U.S. Navy has never been successfully denied access to any international strait or
 archipelagic water and regularly exercises its freedom of navigation and overflight
 rights on the high seas and "innocent passage" through territorial waters;

- The U.S. Navy's Commander's Handbook on the Law of Naval Operations is the
 preeminent operational manual regarding navigational rights and is considered the gold
 standard by maritime nations worldwide, many of which have adopted it for use by their
 own navies; and,
- The United States is a member of the International Maritime Organization and a founding member of the Arctic Council—organizations in which it actually means something to have a "seat at the table."...

The U.S. Navy's support for the navigational rights enshrined in UNCLOS is far outweighed by the convention's non-navigational provisions. The practices of the Navy and the navies of other major maritime powers created the very customary international law upon which the navigational provisions of UNCLOS are based. The Navy enjoys those same navigational rights and freedoms despite non-accession to the treaty. The Navy's insistence that a failure to join UNCLOS will hinder its ability to conduct its global mission successfully is belied by the facts and demonstrably disproved by history. ¹⁹²

June 28, 2012, Hearing

Witnesses at this hearing included Thomas J. Donohue, President and Chief Executive Officer, U.S. Chamber of Commerce; Jack N. Gerard, President and Chief Executive Officer, American Petroleum Institute; Jay Timmons, President and Chief Executive Officer, National Association of Manufacturers; and Lowell C. McAdam, Chairman and Chief Executive Officer, Verizon Communications Inc.

Thomas Donohue stated the following as part of his prepared statement for the hearing:

The U.S. shipping industry depends heavily on the rights enshrined in the Law of the Sea Convention. At any given time, hundreds of U.S. flag ships and ships owned by U.S. companies rely on the freedom of navigation rights codified in the Convention while in transit through the world's oceans. Unsurprisingly, U.S. shipping companies have long been ardent supporters of accession to the Convention. The Chamber of Shipping of America has been a longtime supporter of the Convention and has testified and written letters to this Committee urging the Senate to approve the Treaty.

The Convention guarantees rights of innocent passage through territorial seas, transit passage through straits and archipelagoes, and freedom of all vessels on the high seas. Seafaring vessels, such as container ships, crude oil tankers, and bulk carriers, carry over 95 percent of all goods imported to or exported from the United States. Guaranteeing their free movement is both an economic and a national security concern, as these ships transport the majority of this country's oil and other crucial commodities and goods.

The Convention's detractors argue that U.S. ships can rely on customary international law to ensure their mobility. But customary international law is not well-suited to the needs of business. By definition, it is hard to find and apply customary law because it does not exist in one place. Its rules can and will shift over time. Shipping companies benefit from a set of stable, written rules that they can easily reference during a dispute. The Law of the Sea

¹⁹² Hearing before the United States Senate Committee on Foreign Relations on The Law of the Sea Convention (Treaty Doc. 103-39), Prepared statement of Steven Groves, Bernard and Barbara Lomas Fellow, Margaret Thatcher Center for Freedom, The Heritage Foundation, June 14, 2012, 2:30 p.m., pp. 12-16.

Convention serves this function by codifying key navigational rights in a single, central authority.

Furthermore, robust U.S. leadership on maritime issues is just as important as a set of treaty-based rules. Without U.S. participation, there is a greater likelihood that countries will successfully assert divergent views on the application of the Convention's navigational rules. As a non-party, the U.S. lacks credibility to enforce the consistent application of norms embodied in the Convention. The shipping industry—and industry in general—will benefit from a strong, treaty-based rule of law guided by the United States. ¹⁹³

Author Contact Information

Ronald O'Rourke Specialist in Naval Affairs rorourke@crs.loc.gov, 7-7610

¹⁹³ Before the Committee on Foreign Relations of the United States Senate, Hearing on the United Nations Convention on the Law of the Sea, Testimony of Thomas J. Donohue, President and Chief Executive Officer, U.S. Chamber of Commerce, June 28, 2012, pp. 6-7.