

Iraq: Map Sources

Hannah Fischer

Information Research Specialist

February 6, 2009

Congressional Research Service 7-5700 www.crs.gov RS21396

Summary

This report identifies online sources for maps of Iraq, including government, library, and organizational websites. These sources have been selected on the basis of their authoritativeness and the range, quality, and uniqueness of the maps they provide. Some sources provide up-to-theminute maps; others have been selected for their collection of historical maps. Maps of the Iraq, the Middle East, the status of Al Qaeda in Iraq, and the movement of refugees in Iraq are provided. This report will be updated as needed.

Contents

Map Sources	1

Figures

Figure 1. Map of Iraq	. 3
Figure 2. Map of Middle East	. 4
Figure 3. State of Al Qaeda Iraq	. 5
Figure 4. Infrastructure: Major Ongoing Gulf Region Division [GRD] Projects	. 6

Contacts

Author Contact Information

Map Sources

Links to basic static maps (non-interactive, printable image files) of Iraq and the Middle East region are provided below. Map resources are arranged in alphabetical order, with the exception of the Perry-Castañeda Library website. The Perry-Castañeda Library website description has been placed first because of the exceptional breadth of Iraq maps and links to Iraq maps offered by the Library's website.

Perry-Castañeda Library Map Collection: Iraq Maps

http://www.lib.utexas.edu/maps/iraq.html

The University of Texas Website offers a variety of maps, including many maps from the CIA. It has many historical maps and provides links to Iraq maps on other websites.

Center for Strategic and International Studies

http://www.csis.org/media/csis/pubs/071005_iraqoverview.pdf The Center for Strategic and International Studies report, *Political, Military and Economic Dynamics in Iraq: A Graphic Overview*, includes such maps as "Ethno-Sectarian Violence" in Baghdad (page 12) and "Sunni Response in Anbar" (page 17).

Central Intelligence Agency Maps

https://www.cia.gov/library/publications/cia-maps-publications/Iraq.html The Central Intelligence Agency (CIA) creates maps of various parts of the world and makes some available for viewing by the general public on the Internet. Purchase information is provided at this site.

Global Security

http://www.globalsecurity.org/military/world/iraq/maps.htm Global Security is an online resource that provides background information and news on defense, space, intelligence, WMD, and homeland security issues. Maps found on this website cover administrative, demographic, political, and military topics (including many maps from Department of Defense briefings in 2003 of early Operation Iraqi Freedom military operations).

HIC Humanitarian Information Center for Iraq: Security Maps

http://www.uniraq.org/library/maps.asp These U.N. maps are arranged into two sections—Geographic and Thematic—and can be searched for specific products through the Map Catalogue.

National Geographic Map Machine

http://www.nationalgeographic.com/iraq/

This website offers a large variety of geographic information on nations of the world, including a few maps of Iraq and Baghdad.

New York Times

http://www.nytimes.com/interactive/2007/09/06/world/middleeast/ 20070907_BUILDUP_MAIN_GRAPHIC.html# The *New York Times* has put together an interactive map of post-surge Baghdad neighborhoods, with information on the makeup and outlook of various neighborhoods.

ReliefWeb

http://www.reliefweb.int/rw/rwb.nsf/doc404?OpenForm&cc=irq&rc=3

The Relief Website is a project of the United Nations Office for the Coordination of Humanitarian Affairs (OCHA) and offers information and maps on areas of the world requiring humanitarian relief. Maps of Iraq located on this website, dated 2001 through 2009, include "OCHA Presence in Iraq (in 2009)," "Iraq: Humanitarian Profile – December 2008," and other maps of general interest.

Report to Congress on the Situation in Iraq

http://foreignaffairs.house.gov/110/pet091007.pdf General Petraeus' September 2007 report to Congress includes a number of maps of Iraq, including "State of Al Qaeda Iraq" on page 20.

Special Inspector General for Iraq Reconstruction (SIGIR)

http://www.sigir.mil/reports/quarterlyreports/Jan09/pdf/Report_-_January_2009_LoRes.pdf SIGIR provides quarterly and semi-annual publically available reports directly to the U.S. Congress. The January 2009 report includes such maps as "Major Ongoing GRD [Gulf Region Division] Infrastructure Projects" and "Reconstruction by Province."

United Nations

http://www.un.org/Depts/Cartographic/map/profile/iraq.pdf This website provides the UN reference maps of Iraq in a one-page PDF.

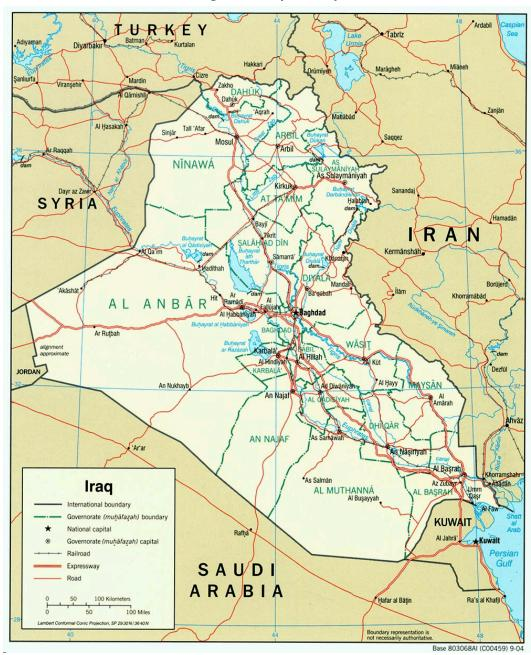


Figure I. Map of Iraq

Source: CIA maps, provided by the Perry-Castañeda Library, at http://www.lib.utexas.edu/maps/middle_east_and_asia/iraq_pol_2004.pdf.

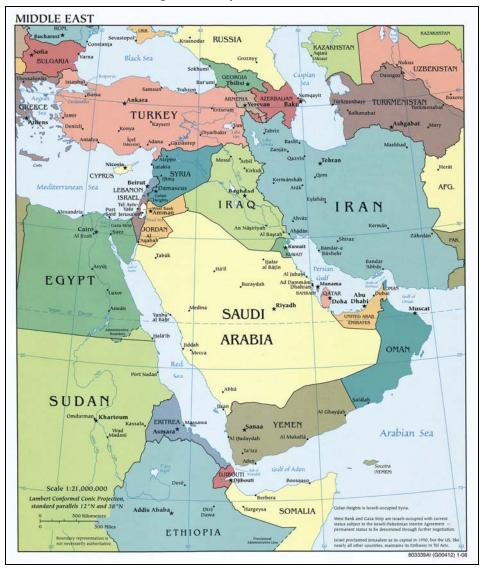


Figure 2. Map of Middle East

Source: CIA maps, provided by the Perry-Castañeda Library, at http://www.lib.utexas.edu/maps/ middle_east_and_asia/txu-oclc-192062619-middle_east_pol_2008.jpg

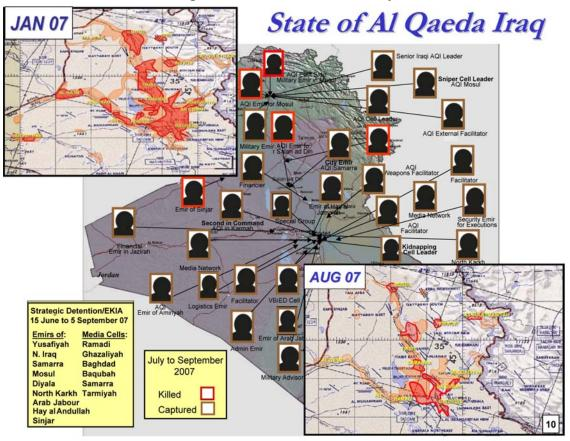


Figure 3. State of Al Qaeda Iraq

Source: General Petraeus, September 2007, "Report to Congress on the Situation in Iraq," pg. 20, at http://foreignaffairs.house.gov/110/pet091007.pdf.



Figure 4. Infrastructure: Major Ongoing Gulf Region Division [GRD] Projects

Source: Special Inspector General for Iraq Reconstruction (SIGIR), at http://www.sigir.mil/reports/ quarterlyreports/Jan09/pdf/Report_-_January_2009_LoRes.pdf. GRD, response to SIGIR data call, 1/5/2009; GRD, "Basrah Children's Hospital: Overview and Status Update," 1/5/2009. Photos: GRD, *Essayons Forward*, Vol 4, Issue 2; DoD, http://www.defenselink.mil/news/briefingslide.aspx?briefingslife=317, 1/13/2009; http://www.symbion-power.com/experience/sub_farabi.html, 1/13/2009; GRD, *Essayons Forward*, Vol 5, Issue 2.

Notes: Figures are estimates; locations on map are approximate. Numbers affected by rounding.

Author Contact Information

Hannah Fischer Information Research Specialist hfischer@crs.loc.gov, 7-8989